

Home Search Collections Journals About Contact us My IOPscience

Cropland/pastureland dynamics and the slowdown of deforestation in Latin America

This content has been downloaded from IOPscience. Please scroll down to see the full text.

2015 Environ. Res. Lett. 10 034017

(http://iopscience.iop.org/1748-9326/10/3/034017)

View the table of contents for this issue, or go to the journal homepage for more

Download details:

IP Address: 210.77.64.110

This content was downloaded on 12/04/2017 at 11:08

Please note that terms and conditions apply.

You may also be interested in:

Land use patterns and related carbon losses following deforestation in South America V De Sy, M Herold, F Achard et al.

Characterizing commercial oil palm expansion in Latin America: land use change and trade Paul Richard Furumo and T Mitchell Aide

Forest carbon emissions from cropland expansion in the Brazilian Cerrado biome Praveen Noojipady, C Douglas Morton, N Marcia Macedo et al.

Assessing the potential additionality of certification by the Round table on Responsible Soybeans and the Roundtable on Sustainable Palm Oil

Rachael D Garrett, Kimberly M Carlson, Ximena Rueda et al.

Trading forests: land-use change and carbon emissions embodied in production and exports of forest-risk commodities

Sabine Henders, U Martin Persson and Thomas Kastner

Global demand for gold is another threat for tropical forests

Nora L Alvarez-Berríos and T Mitchell Aide

Multiple pathways of commodity crop expansion in tropical forest landscapes Patrick Meyfroidt, Kimberly M Carlson, Matthew E Fagan et al.

Water use by terrestrial ecosystems: temporal variability in rainforest and agricultural contributions to evapotranspiration in Mato Grosso, Brazil

Michael J Lathuillière, Mark S Johnson and Simon D Donner

Environmental Research Letters



OPEN ACCESS

RECEIVED

27 August 2014

REVISED

16 January 2015

ACCEPTED FOR PUBLICATION

26 February 2015

19 March 2015

Content from this work

may be used under the terms of the Creative Commons Attribution 3.0

Any further distribution of this work must maintain attribution to the author(s) and the title of the work, journal citation



LETTER

Cropland/pastureland dynamics and the slowdown of deforestation in Latin America

Jordan Graesser¹, T Mitchell Aide², H Ricardo Grau³ and Navin Ramankutty^{1,4}

- Department of Geography, McGill University, Montreal, QC H3A2K6, Canada
- Department of Biology, University of Puerto Rico, Río Piedras, San Juan 00931-3360, Puerto Rico
- Consejo Nacional de Investigaciones Científicas y Técnicas de Argentina, Instituto de Ecología Regional, Universidad Nacional de Tucumán, Yerba Buena, C1033AAJ Tucumán, Argentina
- $Currently\ at\ The\ Liu\ Institute\ for\ Global\ Issues\ and\ Institute\ for\ Resources,\ Environment,\ and\ Sustainability,\ University\ of\ British$ Columbia, 6476 NW Marine Drive, Vancouver, BC V6T 1Z2 Canada

E-mail: jordan.graesser@mail.mcgill.ca

Keywords: cropland, pastureland, land use, remote sensing Supplementary material for this article is available online

Abstract

Latin America has the planet's largest land reserves for agriculture and had the most rapid agricultural expansion during the twenty-first century. A large portion of the expansion replaced forests, as shown by many local and regional studies. However, expansion varied regionally and also replaced other land covers. Further, it is important to distinguish between changes in cropland and pastureland as they produce food at different levels of efficiency and intensity. We used thirteen years (2001–2013) of MODerate Resolution Imaging Spectroradiometer satellite imagery to characterize cropland and pastureland expansion at multiple scales across Latin America. From 2001 to 2013, 17% of new cropland and 57% of new pastureland replaced forests throughout Latin America. Cropland expansion from 2001 to 2013 was less (44.27 Mha) than pastureland (96.9 Mha), but 44% of the 2013 cropland total was new cropland, versus 27% of the 2013 pastureland total, revealing higher regional expansion rates of row crop agriculture. The majority of cropland expansion was into pastureland within core agricultural regions of Argentina, Brazil, Bolivia, Paraguay, and Uruguay. On the contrary, pastureland largely expanded at frontiers, such as central Brazil, western Paraguay, and northern Guatemala. As others have suggested, regional agriculture is strongly influenced by globalization. Indeed, we find an overall decrease in agricultural expansion after 2007, coinciding with the global economic slowdown. The results illustrate agricultural cropland and pastureland expansion across Latin America is largely segregated, and emphasize the importance of distinguishing between the two agricultural systems, as they vary in land use intensity and efficiency.

1. Introduction

Much of the planet's prime arable land has long been transformed by the plow [1, 2], but population growth and rising consumption exert continuing pressure on land for increased food production [3]. Higher production is possible either by intensification on existing agricultural land or expansion into new areas, and Latin America is the region with the greatest remaining potential for increased expansion⁵ [5–7]. However, Latin America's sparsely populated rural areas contain some of the planet's most biodiverse [8] and carbon-rich [9, 10] land reserves. Thus, while Latin America can play a key role in future global and regional food security [11], agricultural expansion could have substantial environmental impacts, particularly on biodiversity [12] and carbon emissions [13, 14]. Much of the region's agricultural expansion is relatively recent, as expansion prior to the mid-1900s was limited by land access and technology in some regions [15] and unfavorable climate and soils in others [16]. But improved road infrastructure and green revolution technologies (e.g., new crop cultivars,

⁵ In Latin America, 1,095 Mha of 2,022 Mha is considered suitable based on data from [4]. This is only slightly higher than sub-Saharan Africa (1,073 Mha of 2,281 Mha).

machinery, fertilizers, pesticides) brought agricultural changes across Latin America.

The 1960s Green Revolution sparked an increase in agricultural production and expansion across Latin America. Since the 1960s, Latin American farmers expanded agriculture faster than anywhere else on the planet. Agricultural area fluctuated during the 1970s and 1980s after a decade of increases in harvested area and production throughout Latin America during the 1960s. Agricultural expansion in Latin America was largely stagnant during the 1990s, although yield improvements continued to raise production. The twenty-first century brought renewed expansion and the largest changes in agriculture area occurred during the 2000s, unprecedented in the region's history until the more recent regional slowdown [17]. Still, agriculture area and production remain unequally distributed (within and among nations) throughout this vast region, with Argentina, Brazil, and Mexico representing the lion's share of both [17]. At the national level, the greatest increases (as a percentage) in harvested area during 2001–2011 occurred in Argentina, Bolivia, Brazil, Guatemala, Paraguay, and Uruguay, and the greatest decreases in Colombia, Cuba, and Mexico [17]. Land cover changes related to this agricultural expansion have been documented in the Brazilian Amazon [18–25], the Bolivian lowlands [26, 27], the Argentine Chaco [16, 28, 29], the Paraguayan Atlantic Forest [30] and Chaco Forest [31, 32], southern Colombia [33], the Lake Maracaibo basin, Venezuela [34], the Yucatán peninsula, Mexico [35], and northern Guatemala [36]. The rapid agricultural expansion in Latin America indicates the region is realizing its vast land potential, with unprecedented growth driven by global food demand for human and livestock consumption [37], currency devaluation [38], policy reform [39], technological and infrastructure improvements [15], land availability [17, 40], and the growing biofuels industry [41]. Pastureland expansion into forests accounted for much of the new agricultural land [18, 19], but recent studies suggest that direct forest to cropland (alternatively, forest-to-pastureland-to-cropland) conversions are becoming more commonplace in some areas [19, 42, 43]. Latin America has more than just forests, though, and its grassland and savanna land reserves have also become hotspots for expansion of row crop agriculture, particularly of maize, soybeans, and sugarcane [17, 26].

Recent literature [19] has drawn attention to cropland/pastureland distinctions at national or regional levels, but *continental* scale analysis of *both* cropland and pastureland is lacking. The few studies that have analyzed land use/cover change (LUCC) dynamics at a continental scale have focused on forest changes, and though agriculture has been identified as one of various drivers of LUCC, cropland/pastureland differences have rarely been scrutinized. Agriculture has and

will expand into forest and non-forest ecosystems, and the rate of expansion and type of agriculture managed will be increasingly vital for a planet with growing food and climate concerns because cropland and pastureland produce food at different levels of intensity and efficiency.

Data from remotely sensed terrestrial observations continue to improve our understanding of the LUCC consequences of agricultural expansion [44, 45]. Openly available global land cover datasets developed with global classification models [46] are not suitable for regional analysis, though, because they focus solely on deforestation, or only provide a single snapshot in time [45, 47, 48]. A similar gap exists in agricultural LUCC information at the regional scale. Studies have either focused on agricultural changes at a country or smaller scale, or forest cover changes on a larger, regional scale [37, 49, 50]. But to our knowledge no study has assessed twenty-first century agricultural changes across Latin America. The most recent large-scale assessment of agricultural expansion in parts of Latin America used a sample of Landsat-derived land cover changes across the tropics to identify sources of new agricultural land during the 1980s and 1990s [44]. However, the study only reported national-level changes owing to the sampling limitations and could not separate potentially important differences in the dynamics between cropland and pastureland. Moreover, the previous study examined change in the 1980s and the 1990s while our analysis examines the most recent decade that witnessed important LUCC dynamics. The contribution of this paper is a comprehensive, 'wall-to-wall' analysis of recent agricultural LUCC across Latin America, the region that experienced the most rapid changes during the twenty-first century. Our analysis covers one of the most important periods of recent change and also includes the agriculturally important South American Southern Cone (Argentina, Chile, and Uruguay) region, whereas most previous regional studies focused on the Amazon.

2. Materials and Methods

Our objective was to investigate where twenty-first century agricultural land cover changes across Latin America occurred, at national, regional, and subnational, non-political hexagon zones, the rates of changes, and the types of land cover that agriculture replaced. We used region-wide satellite-derived data from the MODerate Resolution Imaging Spectroradiometer (MODIS) to characterize the extent of cropland and pastureland expansion in Latin America for every year from 2001 to 2013. We created annual (2001–2013) land cover maps of Latin America following methods similar to [49] and [51]. We characterized five broad land cover classes (table S1)

using high-resolution imagery and predicted them at the MODIS pixel scale (250 m) with a Random Forest classifier [52], using the Random Forest per pixel probabilities to assign land cover classes based on the maximum class probability. We used the same sampling method to collect independent land cover samples for map validation (see SI Materials and Methods, available at stacks.iop.org/ERL/10/034017/mmedia for further details).

Per pixel changes show high inter-annual variability in some areas, though, and annual change results are susceptible to fluctuations from label misclassification. Thus, we analyzed agricultural land cover changes at multiple scales: (1) ecoregions; (2) subprovincial/state political zones; and (3) sub-political hexagon zones. Ecoregions group common environmental characteristics but are relatively large in scale. We used boundaries defined by the World Wildlife Foundation [53]. Political municipality boundaries provide a smaller scale but vary in shape and size between and among countries. There are over 16,000 political municipality zones across Latin America that range in size from less than 1 km² to greater than 150,000 km². Subnational hexagon zones capture subpolitical changes while limiting per pixel geo-registration and misclassification errors, and therefore were used to obtain a more consistent comparison across the region. We chose hexagon shaped zones approximating the mean size of all Latin American municipalities ($\sim 1,200 \text{ km}^2$).

For zonal trends at each scale, we calculated the area of cropland and pastureland within each zone using the classified MODIS pixel count. Similar to [49] and [51], zones were only considered in the change analysis if either class (cropland or pastureland) represented more than one percent of the zone. That is, land cover was considered present if it represented at least 1% of a zone's total cover. Additionally, annual trends were only assessed if cropland or pastureland was present in four or more years of the time period, and sufficient amounts were present in each third (2001-2004, 2005-2008, 2009-2013) of the time period. Twentyfirst century agricultural trends were analyzed per zone with least squares regression models, iteratively chosen among increasing polynomial orders. Following a common statistical approach, outlined in Ray et al [54], we used the Akaike Information Criterion (AIC) of four regression models of area versus time (n = 13): intercept only, linear, quadratic, and cubic. We chose the model with the lowest AIC score to describe change statistics. Then, we determined the model significance using the F-test and p < .01. We computed change trends with the fitted data if the zone had statistically significant change. Net change was calculated from the fitted data end points (e.g., $net = fitted_{2013} - fitted_{2001}$) and the annual change rate was computed from the net change (change per year = net/n). Figure S2 illustrates the regression

selection procedure and the manner in which land cover trends were computed. Thirteen years of land cover data also allowed us to differentiate between the trends in each half (2001–2007 and 2007–2013, centered around the recent global economic crisis) of the time period.

3. Results

The majority of significant agricultural changes from 2001 to 2013 occurred in a few Latin American countries and replaced disparate land covers. Five key regional characteristics were observed: (1) significant cropland expansion was generally limited to Argentina, Brazil, Paraguay, and Uruguay (figure 1 and S3); (2) there was a post-2007 regional slowdown; cropland and pastureland expanded more rapidly across Latin America during the first half of the time period (from 2001 to 2007, mean of significant cropland zones $(1,385 \text{ ha yr}^{-1})$ and pastureland zones (48 ha yr^{-1}) than in the second (from 2007 to 2013, mean of significant cropland zones (9 ha yr⁻¹) and pastureland zones (22 ha yr⁻¹)) (figure 2); (3) agriculture-led deforestation rates were high outside of the Amazon, in the Dry Chaco Forests (western Paraguay and northern Argentina), Caquetá and Putumayo (Colombia), and Petén (Guatemala); (4) cropland, in addition to pastureland, drove deforestation in eastern Paraguay, central Mato Grosso, and the Argentine Chaco; and (5) new cropland came from non-forested land, particularly in the Argentine Pampas region and in the Brazilian Cerrado.

In 2013 there were 101 Mha of cropland and 359 Mha of pastureland within zones of statistically significant change across Latin America (figure 3). 44 Mha of cropland were new cropland, representing 44% of the 2013 total. New pastureland represented a smaller share (27%) of the 2013 total, but a larger area (97 Mha) than cropland. However, national and subnational agricultural trends varied widely throughout the region, and these details are described below.

3.1. Change by Ecoregions

Brazil's Cerrado and Argentina's Humid Pampas ecoregions witnessed the greatest increase in new cropland, with 9.96 Mha and 6.43 Mha added from 2001 to 2013 (figure S4, I and P). The Alto Paraná Atlantic Forest and Espinal had the third and fourth highest amount of new cropland, at 4.8 Mha and 3.14 Mha, respectively (figure S4, M and O). The Chiquitano Dry Forest in Bolivia had substantially less cropland expansion than other ecoregions, but nearly all cropland in the region (97%) was new expansion over the timeframe (figure S4, J). Lastly, the Uruguayan Savanna region had the highest percentage of cropland expansion from a single source, where 58%

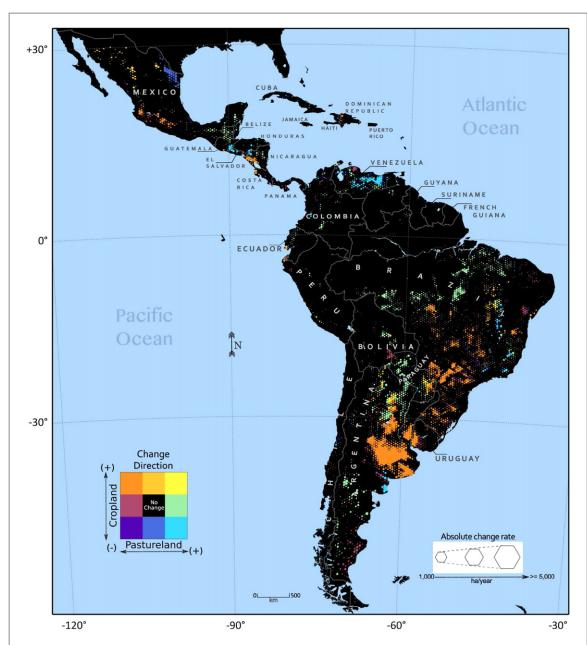


Figure 1. Cropland and pastureland change dynamics across Latin America (2001–2013). The colors illustrate the change direction, and the hexagon zone relative size represents the annual change rate. Zones shown in black had either insufficient cropland or pastureland, or the 13 yr, least squares polynomial trends were non-significant (p < 0.01).

percent of all cropland in 2013 was previously pastureland in 2001 (figure S4, Q).

The Cerrado and Dry Chaco had the greatest amount of new pastureland area, with 13 Mha and 11 Mha, respectively (figure S4, I and K). Fifty-five percent of pastureland in the Tapajós–Xingu Moist Forest was new, the highest percentage in Latin America (figure S4, F), followed by the Dry Chaco (48%) and Xingu–Tocantins Araguaia Most Forest (46%) (figure S4, K and G).

Cropland expanded in contiguous ecoregions in Argentina, Brazil, Paraguay, and Uruguay, as well as in the Central American Dry Forests and Mexico's western ecoregions (figure S5). Pastureland expanded in ecoregions around the Amazon periphery and the Petén–Veracruz Moist Forests. The greatest cropland percentage changes occurred in the Uruguayan Savannas and Humid Pampas, whereas pastureland percentage rates were highest in the Brazilian Amazon (figure S6, right column).

3.2. Change by Administrative Units

Argentina—Cropland in Argentina expanded at a steady rate until around 2007, when cropland area stabilized in the four main agricultural ecoregions (figure S7). From 2001 to 2013, 40% of new cropland came from pastureland while the remaining 4% was previously forested (Figure 3). The bulk of significant

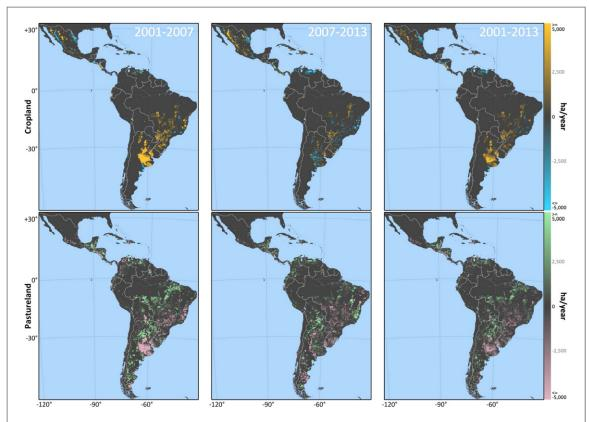


Figure 2. Annual change rate (ha/year) of cropland and pastureland. The inset rows illustrate cropland changes (top row) and pastureland changes (bottom row). The inset columns define the timeframes, (left column = 2001-2007, center column = 2007-2013, right column = 2001-2013).

cropland expansion was around the traditional region, centered on the humid Pampa provinces, Buenos Aires, Córdoba, and Santa Fe (figure 1). This region was predominately cropland in 2001, so most of the expansion was dispersed around the western and southern fringes (figure S8, left map). Thirty percent of all pastureland was new in 2013, with 12% from forest mostly in the northern part of the country and 6% from cropland in the Pampas (figure S8). Cropland expanded most rapidly during the first half of the time period while pastureland expansion remained steady throughout the timeframe (figure S9).

Bolivia—There were 3.71 Mha of new pastureland (17.52 Mha total) in 2013 and 69% came from forests (figure 3). The geographic footprint of cropland expansion was largely limited to the Santa Cruz department. Recent expansion of livestock ranches [55] and displacement of forests occurred closer to the Brazilian border (figure S6).

Brazil—From 2001 to 2013, Brazil added 17.35 Mha of new cropland and 40.54 Mha of pastureland within significant hexagon zones (figure 3). Significant cropland expansion occurred in Mato Grosso, Goiás, matopiba⁶, and in southern Mato Grosso du Sol. (figure 1). Cropland expansion coupled with pastureland contraction was present in Mato Grosso,

Goiás, and Mato Grosso du Sol, while average annual percentage changes were highest in northern Mato Grosso, with the movement of the front toward the Amazon (figure 2, S6, and S9). Significant pastureland expansion was restricted to the 'Arc of Deforestation' region, particularly in eastern Pará state.

Colombia—New agriculture was almost entirely due to pastureland expansion (4.3 Mha) (figure 3). Significant pastureland expansion in the southwest department of Caquetá (figure 1) led to deforestation over the 13 yr timeframe (figure 2).

Guatemala and Nicaragua—Pastureland expanded significantly in northern Guatemala while cropland expanded in western Nicaragua, between Lakes Managua and Nicaragua (figure 1). In both nations, cropland expanded largely into pasturelands while pastures expanded into forests (figure 3).

Paraguay—Cropland expansion rates were highest in eastern Paraguay (figures 1 and S9). Western Paraguayan pastureland expansion rates were among the highest in Latin America, and the vast majority of new pastureland in 2013 came from forested area (figure S8, right map). Unlike in eastern Paraguay, where few Atlantic Forest remnants remain, Paraguay's western forests have remained largely intact until recent decades, but forest to pastureland conversion accounted for 62% of the 0.82 Mha of new pastureland from 2001 to 2013. In

⁶ This region is named after the four neighboring Brazilian states, Maranhão, Tocantins, Piauí and Bahia.

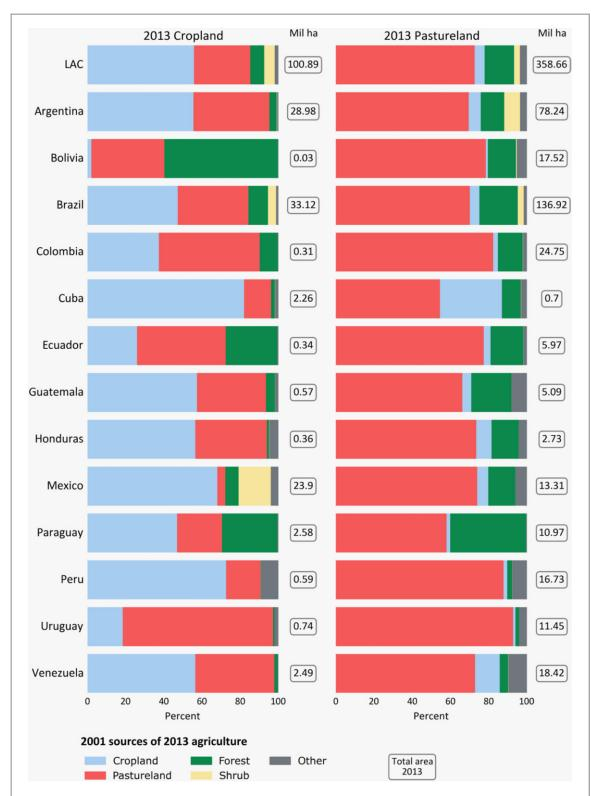


Figure 3. Proportion of 2013 cropland and pastureland from different sources in 2001, calculated from hexagon zones with statistically significant change rates. (See table S1 for class details.)

contrast to the post-2007 slowdown of expansion into the Argentine Chaco and the Brazilian Amazon, the western Chaco region was unique in having constant pastureland expansion over the entire time period (figure 2).

Uruguay-Agricultural changes in western Uruguay came in the form of continued cropland

expansion and pastureland decreases from the mid-1990s and early 2000s [56]. From 2001 to 2013, the largest cropland increases were in western Uruguay (figure S9). Uruguay's pastureland-dominated landscape meant 79% of new cropland replaced pastureland, which was the largest proportion of pastureland to cropland conversion in Latin America (figure 3).

4. Discussion

4.1. Implications of cropland versus pastureland dynamics

Distinguishing between cropland and pastureland LUCC is important because the two systems vary in land use intensity and efficiency, particularly of food production. The manner in which the two agricultural systems produce food has important implications for food security and conservation. Cropland is typically a more efficient way to produce food than pastureland [57]. Pastures are often extensive systems whereas cropland is a more intensive land use; therefore, cropland produces more calories and protein per hectare. In contrast, pastureland expansion in Latin America has largely been for beef production, the most inefficient way to produce meat [58]. Moreover, during the twenty-first century pastureland expanded in frontier areas, often into intact forests, whereas cropland expanded into previously cleared pastureland. Given these modes of expansion, cropland expansion is relatively more favorable to forest conservation, as it requires less land to meet food demand. Thus, pastureland to cropland conversion intensifies production. Intensification does not always lead to land sparing of other land covers (e.g., forest, grassland), though, and requires appropriate, accompanying policies to be effective [59].

Another important implication of our study is that agricultural expansion does not always mean direct loss of forest cover. Global demand for food, feed, and fiber have not ceased, and the unintended consequences (indirect LUCC) of aiming to avoid deforestation could be increased expansion into ecosystems dominated by non-tree species. Regions with significant pastureland area or expansion could be future hosts to cropland farmers. For example, one of the youngest regions for globally-linked agricultural expansion (e.g., soy, palm oil, rubber) is the Colombian Llanos. It is a largely undeveloped pastureland and savanna region where historically, livestock ranching was the dominant agricultural land use. However, recent trends indicate maize, oil palm, rubber, soybeans, and sugarcane are becoming more widespread [60]. Therefore, future agricultural expansion there will likely come from non-tree land covers. Similarly, the Argentine Pampa and Uruguay's savannas are transforming from livestock dominated landscapes to row crop agriculture. Extensive cattle grazing requires plentiful land, which is cheaper in frontier regions (e.g., the Chaco). The emergence of feedlots in the Pampas has reduced pasture area needed and freed land for cropland conversion [61].

4.2. Drivers of agricultural change

What are the major drivers influencing cropland and pastureland dynamics across Latin America? The region is vast and heterogeneous and LUCC drivers vary widely. Laurance *et al* [62] recently highlighted major drivers influencing tropical agricultural expansion, and below we assess these drivers in the context of regional LUCC in Latin America.

Global economy—Declined agricultural expansion has been attributed to successful policies, most notably in Brazil [63]. However, post-2007 global economic decline could just as easily be linked to agricultural slowdown, as Brazil was not alone in witnessing the declining rates of agricultural expansion after 2007. Argentina's declining economy plus soaring inflation may have contributed to the documented reduction in the rate of post-2007 cropland expansion in the Pampas and pastureland expansion in the Chaco. The global economy is perhaps the strongest exogenous force driving agricultural expansion in Latin America [15], and the implications of export-oriented agricultural models could have important consequences for the broad array of food security indicators (e.g., supply, access, nutrition). Further research is needed to understand the effects and tradeoffs (e.g., changing diets [64]) of the changing agricultural production modes.

Food and biofuels demand—Beef prices have risen substantially since 2001 [65] and directly impacted the expansion of grazing lands in Colombia, Brazil [66], Bolivia [26], and Paraguay [31]. Consequently, land devoted to soy has risen [17] in order to meet livestock feed demands. Soy has been one of the most widely scrutinized crops in recent decades, and soy intensification and expansion in SA are well documented [67, 68]. Soy can be pinpointed as the main driver of cropland expansion in Argentina, Bolivia, Brazil, Paraguay, and Uruguay, where the highest cropland expansion rates in Latin America occurred. As livestock grazing has moved to interior regions, traditional grazing regions, such as in the Argentine and Uruguayan grasslands, have transformed in part because soy is more profitable. Demand for food, feed, fiber, and biofuels has contributed to agricultural expansion in Latin America [15], although quantification of such linkages is challenging and rare [64].

Policy—The rates of agricultural change declined after 2007, which is in line with policy enacted to invoke fewer land holding pursuits, such as in Brazil. Recent success stories on declining Amazon deforestation rates are promising. The Soy Moratorium—instated to penalize soy production on post-2006 deforested land [63]—was intended to be temporary, though, and a revision of Brazil's Forest Law or changes to protected areas [69] could free land for clearing. Similarly, Argentine Forest Zonation Law was approved in 2007, and could be linked to decelerated expansion in the north. These policy examples were intended to counteract agricultural expansion, but they have a difficult task competing against larger macroeconomic forces and may indirectly affect neighboring states or countries.

Focus on success stories in the Brazilian Amazon potentially overlooks other regions that may have been indirectly affected by deforestation policies, termed 'leakage'. For example, the soy boom in the early 2000s was blamed for the 'push' of livestock ranchers closer to the Amazon frontier [70]. More recently, effects of Brazilian Amazon deforestation policy may have indirectly caused spillover into the Cerrado or neighboring countries. For example, cropland expansion continued in the Cerrado after 2007 when Amazon deforestation rates declined. Brazil's neighboring countries are also attractive places to acquire new agricultural land. Brazilian farmers have migrated to eastern Paraguay [71] and eastern Bolivia [55], for example, where land is cheaper and Brazilian forest laws do not need to be adhered to. Eastern Paraguay continued to bear cropland expansion after 2007. Moreover, internal displacement of farmers and ranchers in eastern Paraguay to the western Chaco [31] is likely a response to the movements of Brazilian farmers.

Technology—Technological advancements have certainly had an impact on agricultural expansion in Latin America. One of the best examples of this is the Brazilian agricultural frontier. Genetically modified soy varieties and cattle bred for tropical climates have been influential in the wave of expansion around the Amazon, particularly in Mato Grosso. Additionally, the introduction of genetically modified soy varieties to Argentine farmers in the 1990s had a profound impact on soy plantings [72].

Population movement—Road infrastructure has improved in certain Latin American regions and affected population migration as well as agricultural transportation efficiency. Agricultural hotspots such as northern Guatemala [36], the Brazilian Amazon [73], and western Paraguay [31] are now more accessible in part to improved road infrastructure. Roads are a major harbinger of population movement and settlement growth. But they are a vital part of the agricultural supply chain as well because they reduce shipping costs and potentially reduce waste from onfarm storage.

5. Summary and conclusion

Clearly, Latin America has a unique combination of land availability and low rural population density. Our findings illustrate recent agricultural expansion occurred throughout Latin America in an age of technologically-driven intensification, but encroachment into forests declined in recent years. Brazil is the regional agricultural behemoth, and regional and global concerns about Amazonian deforestation has likely played some role in slowing agricultural expansion there. However, deceleration of expansion in Brazil does not preclude expansion elsewhere. The dry forests in western Paraguay, in particular, should be of increasing concern. Forest clearing for pastureland in

the Chaco has showed no signs of slowing over the thirteen years studied here.

One avenue to reduce future expansion is by intensification. The LAC's agricultural regions have substantial room for yield improvements, particularly for maize and soy [74]. Soils in the traditional regions indicate exhaustion [75], though, which raises doubts on whether increasing yields are sufficient to raise production and reduce expansion. Regardless of whether existing cropland production is intensified, the observed replacement of pastureland by cropland illustrates a regional intensification of agriculture. Policy has shown signs of slowing agricultural expansion, but it is an uphill battle as food, feed, fiber, and fuel demand are incessantly increasing. The recent slowdown in agricultural expansion could be temporary, and if expansion accelerates once again it could have significant impacts on biodiversity, natural ecosystems, traditional farming, and indigenous land rights.

Acknowledgments

The authors thank Nora Alvarez-Berríos for her time spent on image interpretation. We would also like to thank two anonymous reviewers for their insightful comments. This research was supported by grant 0709598 from the National Science Foundation to TM Aide and grants from the Moore Foundation and from the National Science and Engineering Research Council of Canada to N Ramankutty.

References

- [1] Ramankutty N and Foley J A 1999 Estimating historical changes in global land cover: croplands from 1700 to 1992 Glob. Biogeochem. Cycles 13 997–1027
- [2] Foley J A et al 2011 Solutions for a cultivated planet Nature 478
- [3] Tilman D, Balzer C, Hill J and Befort B L 2011 Global food demand and the sustainable intensification of agriculture *Proc. Natl Acad. Sci. USA* 108 20260–4
- [4] Fischer G, van Velthuizen H and Nachtergaele F 2011 AEZ v3.0—Global agro-ecological zones model documentation Technical Report (IIASA, Luxemburg)
- [5] Alexandratos N et al 2012 World Agriculture Towards 2030/ 2050: the 2012 Revision Technical Report ESA Working paper (Rome: FAO)
- [6] Deininger K and Byerlee D 2012 The rise of large farms in land abundant countries: do they have a future? World Dev. 40 701–14
- [7] Lambin E, Gibbs H, Ferreira L, Grau R, Mayaux P, Meyfroidt P, Morton D, Rudel T, Gasparri I and Munger J 2013 Estimating the worlds potentially available cropland using a bottom-up approach Glob. Environ. Change 23 892–901
- [8] Myers N, Mittermeier R A, Mittermeier C G, da Fonseca G A and Kent J 2000 Biodiversity hotspots for conservation priorities *Nature* 403 853–8
- [9] Ramankutty N, Gibbs H K, Achard F, Defries R, Foley J A and Houghton R 2007 Challenges to estimating carbon emissions from tropical deforestation Glob. Change Biol. 13 51–66
- [10] Saatchi S S et al 2011 Benchmark map of forest carbon stocks in tropical regions across three continents Proc. Natl Acad. Sci. USA 108 9899–904

- [11] Zeigler M and Truitt Nakata G 2014 The next global breadbasket: how Latin America can feed the world: a call to action for addressing challenges and developing solutions Technical Report (Inter-American Development Bank)
- [12] Wright S 2010 The future of tropical forest species *Ann. New York Acad. Sci.* **1195** 1–27
- [13] DeFries R S, Houghton R A, Hansen M C, Field C B, Skole D and Townshend J 2002 Carbon emissions from tropical deforestation and regrowth based on satellite observations for the 1980s and 1990s Proc. Natl Acad. Sci. USA 99 14256–61
- [14] Karstensen J, Peters GP and Andrew RM 2013 Attribution of CO₂ emissions from Brazilian deforestation to consumers between 1990 and 2010 Environ. Res. Lett. 8 024005
- [15] Killeen T J 2007 A perfect storm in the Amazon wilderness AMBIO: A J. Hum. Environ. 7 102
- [16] Grau H R, Gasparri N I and Aide T M 2005 Agriculture expansion and deforestation in seasonally dry forests of northwest Argentina Environ. Conservation 32 140–8
- [17] FAOSTAT 2013: Food and Agriculture Organization of the United Nations Statistical Databases 2013, Technical Report (New York: United Nations)
- [18] Laurance W F 2007 Switch to corn promotes Amazon deforestation Science 318 1721–1721
- [19] Morton D C, DeFries R S, Shimabukuro Y E, Anderson L O, Arai E, del Bon Espirito-Santo F, Freitas R and Morisette J 2006 Cropland expansion changes deforestation dynamics in the southern Brazilian Amazon Proc. Natl Acad. Sci. USA 103 14637–41
- [20] Walker R, Browder J, Arima E, Simmons C, Pereira R, Caldas M, Shirota R and Zen S d 2009 Ranching and the new global range: Amazônia in the 21st century *Geoforum* 40 732–45
- [21] Bianchi C A and Haig S M 2013 Deforestation trends of Tropical Dry Forests in central Brazil Biotropica 45 395–400
- [22] Carrero G C and Fearnside P M 2011 Forest clearing dynamics and the expansion of landholdings in Apuí, a deforestation hotspot on Brazils Transamazon Highway Ecol. Soc. 16 26
- [23] Brown J C, Koeppe M, Coles B and Price K P 2005 Soybean production and conversion of tropical forest in the Brazilian Amazon: The case of Vilhena, Rondôpnia *AMBIO: A J. Hum. Environ.* 34 462–9
- [24] Pacheco P 2009 Agrarian change, cattle ranching and deforestation: assessing their linkages in southern Pará Environ. Hist. 15 493–520
- [25] Rudorff B F T, Adami M, Aguiar D A, Moreira M A, Mello M P, Fabiani L, Amaral D F and Pires B M 2011 The Soy Moratorium in the Amazon biome monitored by remote sensing images Remote Sens. 3 185–202
- [26] Müller R, Müller D, Schierhorn F, Gerold G and Pacheco P 2012 Proximate causes of deforestation in the Bolivian lowlands: an analysis of spatial dynamics Reg. Environ. Change 12 445–59
- [27] Marsik M, Stevens FR and Southworth J 2011 Amazon deforestation: rates and patterns of land cover change and fragmentation in Pando, northern Bolivia, 1986–2005 Prog. Phys. Geogr. 35 353–74
- [28] Grau H R, Aide T M and Gasparri N I 2005 Globalization and soybean expansion into semiarid ecosystems of Argentina AMBIO: A J. Hum. Environ. 34 265–6
- [29] Zak M R, Cabido M, Cáceres D and Díaz S 2008 What drives accelerated land cover change in central Argentina? synergistic consequences of climatic, socioeconomic, and technological factors Environ. Manage. 42 181–9
- [30] Richards P D 2011 Soy, cotton, and the final Atlantic Forest frontier Prof. Geogr. 63 343–63
- [31] Caldas M M, Goodin D, Sherwood S, Campos Krauer J M and Wisely S M 2015 Land-cover change in the Paraguayan Chaco: 2000-2011 J. Land Use Sci. 10 1–18
- [32] Huang C et al 2009 Assessment of Paraguay's forest cover change using Landsat observations Glob. Planet. Change 67 1–12

- [33] Etter A, McAlpine C, Wilson K, Phinn S and Possingham H 2006 Regional patterns of agricultural land use and deforestation in Colombia, Agriculture Ecosyst. Environ. 114 369–86
- [34] Portillo-Quintero C, Sanchez A, Valbuena C, Gonzalez Y and Larreal J 2012 Forest cover and deforestation patterns in the Northern Andes (Lake Maracaibo Basin): a synoptic assessment using MODIS and Landsat imagery Appl. Geogr. 35 152–63
- [35] Roy Chowdhury R 2006 Landscape change in the Calakmul Biosphere Reserve, Mexico: modeling the driving forces of smallholder deforestation in land parcels Appl. Geogr. 26 129–52
- [36] López-Carr D 2012 Agro-ecological drivers of rural outmigration to the Maya Biosphere Reserve, Guatemala Environ. Res. Lett. 7 045603
- [37] Pacheco P, Aguilar-Støen M, Börner J, Etter A, Putzel L and Diaz M D C V 2010 Landscape transformation in Tropical Latin America: assessing trends and policy implications for REDD+ Forests 2 1–29
- [38] Richards P D, Myers R J, Swinton S M and Walker R T 2012 Exchange rates, soybean supply response, and deforestation in South America Glob. Environ. Change 22 454–62
- [39] World Bank 2013 Agricultural exports from Latin America and the Caribbean: harnessing trade to feed the world and promote development World Bank Operational Studies 16048 (Washington, DC: The World Bank)
- [40] Grau H R and Aide M 2008 Globalization and land-use transitions in Latin America Ecol. Soc. 13 16
- [41] Martinelli L A and Filoso S 2008 Expansion of sugarcane ethanol production in Brazil: environmental and social challenges Ecol. Appl. 18 885–98
- [42] Gasparri N, Grau H and Gutierrez Angonese J 2013 Linkages between soybean and neotropical deforestation: coupling and transient decoupling dynamics in a multi-decadal analysis Glob. Environ. Change 23 1605–14
- [43] Macedo M N, DeFries R S, Morton D C, Stickler C M, Galford G L and Shimabukuro Y E 2012 Decoupling of deforestation and soy production in the southern Amazon during the late 2000s Proc. Natl Acad. Sci. USA 109 1341–6
- [44] Gibbs H K, Ruesch A, Achard F, Clayton M, Holmgren P, Ramankutty N and Foley J 2010 Tropical forests were the primary sources of new agricultural land in the 1980s and 1990s Proc. Natl Acad. Sci. USA 107 16732–7
- [45] Hansen M *et al* 2013 High-resolution global maps of 21stcentury forest cover change *Science* 342 850–3
- [46] Friedl M A, Sulla-Menashe D, Tan B, Schneider A, Ramankutty N, Sibley A and Huang X 2010 MODIS Collection 5 global land cover: algorithm refinements and characterization of new datasets *Remote Sens. Environ.* 114 168–82
- [47] Blanco P D et al 2013 A land cover map of Latin America and the Caribbean in the framework of the SERENA project Remote Sens. Environ. 132 13–31
- [48] Giri C and Long J 2014 Land cover characterization and mapping of South America for the year 2010 using Landsat 30 m satellite data Remote Sens. 6 9494–510
- [49] Aide T M, Clark M L, Grau H R, López-Carr D, Levy M A, Redo D, Bonilla-Moheno M, Riner G, Andrade-Núñez M J and Muñiz M 2013 Deforestation and reforestation of Latin America and the Caribbean (2001-2010) Biotropica 45 262–71
- [50] Hansen M C et al 2008 Humid tropical forest clearing from 2000 to 2005 quantified by using multitemporal and multiresolution remotely sensed data Proc. Natl Acad. Sci. USA 105 9439–44
- [51] Clark M L, Aide T M and Riner G 2012 Land change for all municipalities in Latin America and the Caribbean assessed from 250 m MODIS imagery (2001–2010) Remote Sens. Environ. 126 84–103
- [52] Breiman L 2001 Random Forests Mach. learn. 45 5–32
- 53] Olson D M et al 2001 Terrestrial ecoregions of the world: a new map of life BioScience 51 933–8

- [54] Ray D K, Ramankutty N, Mueller N D, West P C and Foley J A 2012 Recent patterns of crop yield growth and stagnation *Nat. Commun.* 3 1293
- [55] Urioste M 2012 Concentration and foreignisation of land in Bolivia Can. J. Dev. Stud. 33 439–57
- [56] Baldi G and Paruelo J M 2008 Land-use and land cover dynamics in South American temperate grasslands Ecol. Soc. 136
- [57] Macchi L, Grau H R, Zelaya P V and Marinaro S 2013 Tradeoffs between land use intensity and avian biodiversity in the dry Chaco of Argentina: a tale of two gradients, agriculture *Ecosyst. Environ.* 174 11–20
- [58] Cassidy E S, West P C, Gerber J S and Foley J A 2013 Redefining agricultural yields: from tonnes to people nourished per hectare Environ. Res. Lett. 8 034015
- [59] Ceddia M G, Bardsley N O, Gomez-y Paloma S and Sedlacek S 2014 Governance, agricultural intensification, and land sparing in tropical South America Proc. Natl Acad. Sci. USA 111 7242–7
- [60] Castiblanco C, Etter A and Aide T M 2013 Oil palm plantations in Colombia: a model of future expansion *Environ. Sci. Policy* 27 172–83
- [61] Guevara J and Grünwaldt E 2012 Status of beef cattle production in Argentina over the last decade and its prospects Livestock Production ed K Javed (Rijeka: InTech) pp 117–34
- [62] Laurance W F, Sayer J and Cassman K G 2014 Agricultural expansion and its impacts on tropical nature *Trends Ecol. Evol.* 29 107–16
- [63] Nepstad D et al 2014 Slowing Amazon deforestation through public policy and interventions in beef and soy supply chains Science 344 1118–23
- [64] Brown J C, Rausch L and Gronau Luz V 2014 Toward a spatial understanding of staple food and nonstaple food production in Brazil Prof. Geogr. 66 249–59
- [65] GEM commodities, World Bank Group http://data. worldbank.org/data-catalog/commodity-price-data
- [66] McAlpine C A, Etter A, Fearnside P, Seabrook L and Laurance W 2009 Increasing world consumption of beef as a driver of regional and global change: a call for policy action based on evidence from Queensland (Australia), Colombia and Brazil Glob. Environ. Change 19 21–33

- [67] Dros J M 2004 Managing the soy boom: two scenarios of soy production expansion in South America Technical Report (AIDEnvironment, Amsterdam)
- [68] Pacheco P 2012 Soybean and oil palm expansion in South America: a review of main trends and implications CIFOR Working Paper 90 (Bogor, Indonesia: Center for International Forestry Research CIFOR)
- [69] Bernard E, Penna L and Araújo E 2014 Downgrading, downsizing, degazettement, and reclassification of protected areas in Brazil *Conservation Biol.* 28 939–50
- [70] Angelsen A and Kaimowitz D 2001 Agricultural Technologies and Tropical Deforestation (Wallingford, UK: CABI Publishing)
- [71] Galeano L A 2012 Paraguay and the expansion of Brazilian and Argentinian agribusiness frontiers Can. J. Dev. Stud. 33 458–70
- [72] Leguizamón A 2014 Modifying Argentina: GM soy and socio-environmental change $Geoforum\,53\,149-60$
- [73] Laurance W F, Goosem M and Laurance S G 2009 Impacts of roads and linear clearings on tropical forests *Trends Ecol. Evol.* 24 659–69
- [74] Licker W F, Johnston M, Foley J A, Barford C, Kucharik C J, Monfreda C and Ramankutty N 2010 Mind the gap: how do climate and agricultural management explain the yield gap of croplands around the world? Glob. Ecol. Biogeogr. 19 769–82
- [75] Mueller N D, Gerber J S, Johnston M, Ray D K, Ramankutty N and Foley J A 2012 Closing yield gaps through nutrient and water management *Nature* 490 254–7
- [76] Arvor D, Jonathan M, Meirelles MSP, Dubreuil V and Durieux L 2011 Classification of MODIS EVI time series for crop mapping in the state of Mato Grosso, Brazil Int. J. Remote Sens. 32 7847–71
- [77] Galford G L, Mustard J F, Melillo J, Gendrin A, Cerri C C and Cerri C E 2008 Wavelet analysis of MODIS time series to detect expansion and intensification of row-crop agriculture in Brazil Remote Sens. Environ. 112 576–87
- [78] Roy D P, Ju J, Kline K, Scaramuzza P L, Kovalskyy V, Hansen M, Loveland T R, Vermote E and Zhang C 2010 Webenabled Landsat data (WELD): Landsat ETM+ composited mosaics of the conterminous United States Remote Sens. Environ. 114 35–49