





United Nations Educational, Scientific and Cultural Organization

•


WORLD METEOROLOGICAL ORGANIZATION

INTERGOVERNMENTAL OCEANOGRAPHIC COMMISSION (OF UNESCO)

# SHIP OBSERVATIONS TEAM (SOT) IMPLEMENTATION STRATEGY

Version 1.0, March 2014

2014



# SHIP OBSERVATIONS TEAM (SOT) IMPLEMENTATION STRATEGY

2014

**JCOMM Technical Report No. 61** 

#### **NOTES**

#### WMO DISCLAIMER

#### **Regulation 42**

Recommendations of working groups shall have no status within the Organization until they have been approved by the responsible constituent body. In the case of joint working groups the recommendations must be concurred with by the presidents of the constituent bodies concerned before being submitted to the designated constituent body.

#### Regulation 43

In the case of a recommendation made by a working group between sessions of the responsible constituent body, either in a session of a working group or by correspondence, the president of the body may, as an exceptional measure, approve the recommendation on behalf of the constituent body when the matter is, in his opinion, urgent, and does not appear to imply new obligations for Members. He may then submit this recommendation for adoption by the Executive Council or to the President of the Organization for action in accordance with Regulation 9(5).

#### © World Meteorological Organization, 2014

The right of publication in print, electronic and any other form and in any language is reserved by WMO. Short extracts from WMO publications may be reproduced without authorization provided that the complete source is clearly indicated. Editorial correspondence and requests to publish, reproduce or translate this publication (articles) in part or in whole should be addressed to:

Tel.: +41 (0)22 730 84 03

Fax: +41 (0)22 730 80 40

E-mail: Publications@wmo.int

Chairperson, Publications Board World Meteorological Organization (WMO) 7 bis, avenue de la Paix P.O. Box No. 2300 CH-1211 Geneva 2, Switzerland

#### IOC (OF UNESCO) DISCLAIMER

The designations employed and the presentation of material in this publication do not imply the expression of any opinion whatsoever on the part of the Secretariats of UNESCO and IOC concerning the legal status of any country or territory, or its authorities, or concerning the delimitation of the frontiers of any country or territory.

# SOT Implementation Strategy – Version 1.0, March 2014

# CONTENTS

	Rec	ord of changes	6
	Fore	eword	7
1.	INTF	RODUCTION	9
2.		IONALE AND USER REQUIREMENTS	
		ate monitoring requirements	
2.2		climate requirements	
2.3	SOT	contribution to the implementation of WIGOS	12
-		P FLEETS	
		ntary Observing Ship Scheme (VOS)	
		of Opportunity Programme	
		omated Shipboard Aerological Programme (ASAP)	
		Associated Programmes	
		ASSOCIATED TOGRAMMES	
		ing of observations	
		a Collection (ship to shore)	
-		ument and ship metadata	
		distribution of the data	
		masking issue	
		ection of delayed mode VOS data	
4.7		itoring of VOS data	
4.8		itoring of VOSClim data	
4.9		itoring of ASAP data	
		itoring of SOOP data	
		er sources of data	
5.		PPORTING ACTIVITIES	
		Meteorological Officers	
-		ruitment strategies	
-		acity-Building and user workshops	
		c Teams and Pilot Projects	
		stance to other programmes	
		er outreach activities	
		OURCE REQUIREMENTS	
		nan resources	
		dware and procurement	
7.		SOT ROLE WITHIN JCOMM, AND THE UMBRELLA ORGANIZATION, WMO AND IOC	
Annex I		SOT Terms of Reference	39
Annex I	I	SOT Task Teams	
Annex I	II	Overarching SOT Implementation Plan4	
Annex I		SOT Key Performance Indicators4	
Annex \		XBT Line Responsibilities4	
Annex \		VOS Donation Programme4	
Annex \		Status maps5	
Annex \		Contact points6	
Annex I		Types of ship masking schemes	
Annex >		Criteria used for the monitoring of VOS and VOSClim data	
Annex >		SOT Implementation Plan6	
Annex >	ΚII	Publications and references	32
Acronyn	ns		34

# **RECORD OF CHANGES**

Version No	Date	Author	Change
0.50	Dec. 2011	Secretariat	First draft based on SOT recommendations
0.60	17 July	G. Ball	Reviewed version (main body) –
	2012		comments/questions added
0.65	25 Jul.	G. Ball	Reviewed version (annexes) –
	2012		comments/questions added
0.70	25 Jul.	Secretariat	Reviewed version – some
	2012		comments/questions addressed
0.80	14 Jan.	Secretariat	Some ongoing actions from SOT-6 added
	2013		
0.90	13 Mar.	G. Ball	Final review before submission to SOT-7
	2013		
0.95	28 Mar.	M: Kramp	Status maps updated;
	2013		File format converted to docx
0.99	7 June	Secretariat	Updated draft per SOT-7 outcome and
	2013		review
1.00	12 Mar.	G. Ball	First official version per SOT-7 subsequent
	2014		recommendations

#### **FOREWORD**

The Ship Observations Team (SOT) was established in 2001, jointly by the World Meteorological Organization (WMO) and the Intergovernmental Oceanographic Commission (IOC) of UNESCO, to build on synergies between the three Panels involved in coordinating global ship-based observing programmes, i.e. the Voluntary Observing Ship (VOS) Scheme, the Ship-of-Opportunity Programme (SOOP), and the Automated Shipboard Aerological Programme (ASAP), with a view to an eventual possible full-integration of ship-based observing systems on commercial and research vessels.

In recognition of these new developments and expanded requirements, and in the context also of the implementation plans and requirements of the Global Ocean Observing System (GOOS), the Global Climate Observing System (GCOS), the WMO Integrated Global Observing System (WIGOS), and the Global Framework for Climate Services (GFCS), the SOT agreed in 2011 at its sixth Session on the need for an SOT Implementation Strategy, which would provide an overall framework for the Team's work, and at the same time enable it and its members to react appropriately to future developments. A draft strategy document was prepared for the Team by Mr Graeme Ball, reviewed and revised at the SOT session in 2013, and is now published in this JCOMM Technical Report.

This document provides the rationale for the strategy of the SOT for the implementation of the ship fleets under its responsibility in the foreseeable future. It particularly includes an overarching implementation plan, and a detailed implementation plan with clear objectives, and some performance targets.

The SOT will regularly review its mission in the light of changing research, organizational and operational imperatives, and will update this document and its terms of reference as appropriate. The SOT will continue to explore ways to expand its membership, in particular through enhanced links with countries operating ship observing fleets supporting WMO and IOC applications.

Graeme Ball (Australia)

(Chairman of the SOT)

[page left intentionally blank]

#### SHIP OBSERVATIONS TEAM (SOT) IMPLEMENTATION STRATEGY

#### 1. INTRODUCTION

- 1.1 The Ship Observations Team (SOT) was established by the WMO/IOC Joint Technical Commission for Oceanography and Marine Meteorology (JCOMM) at its first session (JCOMM-I, Akureyri, Iceland, June 2001), and renewed at its second (JCOMM-II, Halifax, Nova Scotia, Canada, September 2005), and third Sessions (JCOMM-III, Marrakech, Morocco, November 2009). It was created to build on synergies between the three Panels involved in coordinating global ship-based observing programmes addressing observational requirements of WMO and IOC applications, with a view to an eventual possible full-integration of ship-based observing systems on commercial and research vessels. The three Panels include the Voluntary Observing Ship (VOS) Scheme, the Ship-of-Opportunity Programme (SOOP), and the Automated Shipboard Aerological Programme (ASAP).
- 1.2 Ships participating in the VOS volunteer to take surface meteorological and surface oceanographic observations while ASAP vessels acquire upper air observations over data-sparse ocean areas by means of automated radiosonde systems. Similarly, the SOOP involves volunteer merchant and scientific ships that acquire oceanographic measurements using one or more scientific instruments such as Expendable Bathythermographs (XBTs) and thermo-salinographs.
- 1.3 Membership to the Team is open, and comprises operators of VOS, SOOP and ASAP, as well as representatives from other groups (hereafter called SOT associated programmes) using ships as observing platforms. It also includes representatives from: monitoring centres; data management centres and bodies; INMARSAT and other communication systems; manufacturers; scientific advisory bodies; and users as appropriate.
- 1.4 The Terms of Reference of the SOT are given in <u>Annex I</u>.
- 1.5 The SOT will regularly review its mission in the light of changing research, organizational and operational imperatives, and will update this document and its terms of reference as appropriate. The SOT will continue to explore ways to expand its membership, in particular through enhanced links with countries operating ship observing fleets supporting WMO and IOC applications (*action*).
- 1.6 The overarching implementation plan for the SOT is provided in <u>Annex III</u>. Implementation Actions (referred as "(**action**)" in the text) derived from the SOT implementation strategy are proposed and detailed in the SOT Implementation Plan in <u>Annex XI</u> with time frame, responsible body or actor, and performance indicator.
- 1.7 The SOT contribution to the JCOMM Observations (OPA) and Data Management (DMPA) Programme Area priority activities for 2012-2016 is detailed in Section 7 below.

#### 2. RATIONALE AND USER REQUIREMENTS

2.0.1 Neither global programmes such as the WMO-IOC-UNEP-ICSU Global Climate Observing System (GCOS), the IOC-WMO-UNEP-ICSU Global Ocean Observing System (GOOS), and the WMO World Weather Watch (WWW), nor indeed the SOT and its sub-Panels (i.e. the VOS Panel – VOSP–, and the SOOP Implementation Panel – SOOPIP), currently operate as funding bodies for observational networks. Instead, all commitments for the implementation of these networks are made nationally to address the requirements of these global programmes, including through the VOSP, SOOPIP, and SOT associated programmes. Any SOT implementation strategy must attempt to reconcile the needs and aspirations of the global programmes with those of the ship-based observation operators and funders, and align with the

WMO and IOC Strategic Planning. Ultimately, it is an objective of the implementation strategy to assist in the unlocking of sustained national funding in support of the wider regional and global needs, at the same time recognizing that the aims of the programme operator remain paramount.

- Although this strategy is restricted to ship-based observations, the Team recognizes that drifting buoys, moored buoys, sub-surface floats and profilers will also play a fundamental role as in situ platforms in any future ocean observation network.
- 2.0.3 There are four major met-ocean application areas that critically depend on highly accurate observations of met-ocean parameters: (a) Numerical Weather Prediction (NWP); (b) Climate monitoring (such as undertaken through GCOS); (c) Seasonal to Inter-annual Forecast (SIAF); and (d) Met-Ocean Applications, including for example Met-Ocean Forecasts and Services (MOFS), marine services and ocean mesoscale forecasting.
- 2.0.4 The OceanObs'09 (21-25 September 2009, Venice Italy) was organized to celebrate progress in implementing the existing initial ocean observing system, realizing societal benefits from it and highlighting its potential; and develop a process for building consensus for sustaining and evolving systematic and routine global ocean observations over the next 10 years in support of societal benefits. The Team will address the recommendations from OceanObs'09, and in particular those from the Community White Papers<sup>8</sup> that directly relate to ship observations.

#### 2.1 **Climate monitoring requirements**

- 2.1.1 The climate monitoring requirements have been endorsed and developed by GCOS and the UNFCCC4, and fall within the remit of the Group on Earth Observation (GEO), established by the Earth Observation Summit in 2003. Climate aspects are detailed in the Implementation Plan for the Global Observing System for Climate in Support of the United Nations Framework Convention on Climate Change (UNFCCC) (GCOS-92, October 2004)<sup>5</sup>, and its 2010 update (GCOS-138)<sup>7</sup>.
- To address observational requirements, the SOT Implementation Strategy is following the 2.1.2 JCOMM Observations Programme Area (OPA) Implementation Goals (OPA-IG), which is essentially a response of JCOMM to the GCOS Implementation Plan (GCOS-IP) on how to implement ocean observing systems according to defined targets and specific recommendations to WMO Members and IOC Member States. The OPA-IG also includes some non-climate related elements addressing the recommendations arising from the WMO Rolling Review of Requirements (RRR).
- The SOT has reviewed the 2010 update of the GCOS Implementation Plan, and agreed 2.1.3 that the following actions from this plan were particularly relevant to the SOT Implementation Strategy and should be addressed:
  - [GCOS Action O3] Improve the number and quality of climate-relevant marine (i) surface observations from the VOS [for both marine meteorological and oceanographic Essential Climate Variables]. Improve metadata acquisition and management for as many VOS as possible through VOSClim<sup>1</sup>, together with improved measurement systems (action).
  - [Action O11] Implement a programme to observe sea-surface salinity to include (ii) Argo profiling floats, surface drifting buoys, SOOP ships, tropical moorings, reference moorings, and research ships (action).
  - (iii) [Action O21] Establish plan for, and implement, global Continuous Plankton Recorder (CPR) surveys [towed from commercial vessels] (action).
  - [Action O25] Sustain the Ship of Opportunity XBT<sup>2</sup>/XCTD<sup>3</sup> transoceanic network of (iv) about 40 sections (action).

XCTD: Expendable Conductivity/Temperature/Depth

VOSClim: VOS Climate Project (now terminated, and VOSClim class of vessel introduced in the VOS Scheme)

XBT: Expendable BathyThermograph

- 2.1.4 Specific key performance indicators have also been agreed upon for the VOS and the VOS Climate component of the VOS, as well as for the SOOP (*action*). These are defined in *Annex IV*.
- 2.1.5 The GCOS Ocean Observations Panel for Climate (OOPC) is also planning to investigate how to reconcile ocean heat content, sea level, and energy identified imbalances, with focus on the error budget and sampling requirements. The action (with high level of participation from the SOOP XBT community) would attempt to involve both the scientific community and funders of the ocean observing system, in a pilot activity to better engage funders (*action*). The JCOMM OPA is also planning to develop complementary metrics of the ongoing intensity of effort in maintaining different components of the ocean observing system.
- 2.1.6 The OOPC has also expressed the requirement for collecting and transmitting high temporal resolution (i.e., at least hourly) Sea Surface Temperature (SST) measurements from *in situ* sources in order to resolve the diurnal cycle of SST and the foundation temperature. The Team is moving towards establishing a Pilot Project in this regard (*action*).
- 2.1.7 The SOT will particularly strive to:
  - (i) develop metrics of intensity of effort in maintenance of the observing networks on the Port Meteorological Officers (PMO) network, on VOSClim class growth, or on SOOP line maintenance, recalling the need to keep the metrics simple to calculate (*action*);
  - (ii) encourage the SOOP science community to develop XBT-based indices of currents and subsurface ocean state, and think about how they link to climate impacts on land, as a way of boosting interest in the climate community in XBT data (*action*);
  - (iii) encourage the Southern Ocean Observing System (SOOS) and OOPC to develop an observing strategy for the seasonal ice and under-ice zones (*action*);
  - (iv) encourage development at JCOMM level of metrics dealing with data quality and flow from VOS and from SOOP (*action*);
  - (v) identify tracking of poorly-covered VOS areas to target ship recruitment for global coverage through reinforcement of new efforts at the JCOMM *in situ* Observations Programme Support Centre (JCOMMOPS) (*action*).

#### 2.2 Additional requirements

- 2.2.1 By addressing the climate monitoring requirements while at the same time recognizing the need of operational applications for real-time data, it is believed that most of the requirements of the targeted WMO and IOC applications will be met. Yet some specific additional requirements derived from the WMO Rolling Review of Requirements (RRR) are being considered by the SOT.
- 2.2.2 The WMO Rolling Review of Requirements (RRR) is an exercise to develop a consensus view on the design and implementation of composite observing systems, in particular where the need and implementation occur on global or regional scales. The RRR is looking at 12 applications areas, the followings ones being particularly relevant to marine meteorological and ocean observations:
  - Climate Monitoring (GCOS)
  - Seasonal to Inter-annual Forecasts (SIAF);
  - Ocean Applications;
  - Global Numerical Weather Prediction (GNWP):
  - High Resolution Numerical Weather Prediction (HRNWP);
  - Nowcasting and Very Short Range Forecasting (NVSRF).
- 2.2.3 Looking at the statements of guidance (i.e. gap analysis) for the above applications, the SOT agreed that the non-climate requirements where gaps have been identified could be addressed as following:

- (i) Increasing the number of aerological profiles for GNWP can be achieved through consolidating the ASAP Programme and through enhanced cooperation with institutions operating Research Vessels, and with the navies (*action*);
- (ii) Increasing the number of VOS (*action*) will permit to address the requirements for more surface meteorological data required by GNWP, HRNWP, and NVSRF, and for heat surface flux as required by SIAF. Equatorial areas, where the atmospheric pressure signal is typically weak, would benefit from a greatly increased density of wind observations but requirements for accurate in situ pressure measurements from these regions have also been expressed by NWP at a resolution of 500km x 500 km. Spatial surface air pressure coverage is marginal for marine services applications. Mean sea level pressure is vital to detect and monitor atmospheric phenomena over the oceans (e.g., tropical cyclones) that significantly constrain shipping. Even very isolated stations may play an important role in synoptic forecasting, especially when they point out differences with NWP model outputs.
- (iii) Precipitation, snow, ice thickness are measurements that cannot realistically be easily achieved by the VOS operators using available technology;
- (iv) Automated wave/sea state sensors required for Ocean Applications and GNWP & HRNWP could be developed by the community. In situ wave measurements are currently too sparse in the open ocean. The vast majority of existing wave measurements are made in the coastal margins of North America and Western Europe, with a huge data void in most of the rest of the global ocean, particularly in the southern ocean and the tropics, while other existing observational systems have often considerable coverage in these areas. The JCOMM Expert Team on Wind Waves and Storm Surges (ETWS) has called for additional wave measurements comprising, at a minimum, significant wave height, peak period and 1-D spectra, hourly in real-time, for assimilation into coupled atmosphere-ocean wave models for real-time forecasting activities, and subsequent verification. These are required for Maritime Safety Services, calibration / validation of satellite wave sensors, the description of the ocean wave climate and its variability on seasonal to decadal time scales, and the role of waves in the coupled ocean-atmosphere system, and their inclusion in weather and climate models. Satellite bias correction validation requirement is for average 1000km spacing with minimum 10% / 25cm accuracy for wave height and 1 second for wave period. Considering the lack of wave data, the SOT is inviting ship operators and Team Members to increase wave measurements (mainly visual observations), particularly from open ocean areas, in the Southern Ocean, and the tropics. The SOT Task Team on Instrument Standards was requested to address feasibility (action);
- (v) Ocean surface currents (required for SIAF) derived from the ship's position could be distributed provided the BUFR<sup>4</sup> template for VOS data accommodates for this. The JCOMM Data Management Programme Area (DMPA) Task Team on Table Driven Codes (TT-TDC) was requested to address the inclusion of VOS current data as part of the BUFR template for VOS data (action).
- 2.2.4 Recent studies using models that allow assimilation of non-synoptic-hour data have demonstrated the positive impact of such data. In particular, the inclusion of hourly extra-tropical surface pressure data was found to significantly, improve forecast quality, particularly in the southern hemisphere. Non-synoptic-hour data are not routinely reported by all ships (only ships with AWS systems do report hourly observations). The Team will strive to increase the number of AWS systems installed on ships. The Team will also support other technology developments, e.g., the use of adaptive sampling to increase the impact and cost effectiveness of ship observations.

#### 2.3 SOT contribution to the implementation of WIGOS

<sup>4</sup> FM 94 BUFR GTS format: Binary Universal Form for Representation of meteorological data

- 2.3.1 The WMO Integrated Global Observing System (WIGOS) is a major contribution of the World Meteorological Organization (WMO) to address the need for more extensive and advanced information for WMO Members so that they can continue to improve service quality and service delivery. To meet the demands of the future, WMO Members must continue their legacy of contributions by taking full advantage of advances in observation and telecommunication technologies and to increase our science based understanding of the Earth and its environment: the end result being better prediction and assessment of potential impacts of weather and climate related events to provide the required information for the public and policy and decision makers.
- 2.3.2 The WMO Fifteenth Congress (Cg-XV, Geneva, Switzerland, 7-25 May 2007) therefore decided that the enhanced integration of the WMO observing system should be pursued as a strategic objective of the WMO. Through Resolution 50 (Cg-XVI), the WMO Sixteenth Congress (Cg-XVI, Geneva, Switzerland, 16 May 3 June 2011) decided to implement WIGOS during the period 2012 to 2015. WIGOS will establish an integrated, comprehensive and coordinated observing system to satisfy in a cost-effective and sustained manner the evolving observing requirements of WMO Members and will enhance coordination of WMO observing systems with those of partner organizations, such as the Intergovernmental Oceanographic Commission (IOC) of the United National Educational, Scientific and Cultural Organization (UNESCO), for the benefit of society.
- 2.3.3 Following the legacy recommendations of the JCOMM Pilot Project for WIGOS, the SOT agreed to play the following role in the WIGOS Implementation Phase (2012-2015) to achieve better integration of marine meteorological and other appropriate oceanographic observations into WIGOS:
- (i.) Referring to legacy recommendation 2, the Team agreed to contribute to the review of WMO and IOC Publications through its Task Team on Instrument Standards, and other Task Teams as appropriate (*action*);
- (ii.) Referring to legacy recommendation 3, the Team invited its members to make sure that instrument/platform metadata related to ship-based observations are properly collected and made available through the appropriate channels, taking particular attention to SST and Sea Surface Salinity (SSS) data (*action*).
- (iii.) Referring to legacy recommendation 4, the Team agreed to contribute to the development of JCOMM guidelines for marine instrument intercomparisons through its Task Team on Instrument Standards, and liaise with the JCOMM Observations Coordination Group (OCG) as appropriate (*action*);
- (iv.) Referring to legacy recommendation 5, the Team invited its members to use the facilities offered at the WMO-IOC Regional Marine Instrument Centres (RMIC) in the view to ensure better traceability of ship observations to international standards (*action*);
- (v.) Referring to legacy recommendation 6, the Team invited the manufacturers of ship-based observation instrumentation to participate in the HMEI<sup>5</sup> (*action*);
- (vi.) Referring to legacy recommendation 9, the Team invited its members (VOS, SOOP, ASAP) and the associated programmes (IOCCP<sup>6</sup>, GO-SHIP<sup>7</sup>, FerryBox, OceanScope, etc.) to make sure that discovery metadata about ship-based observational data-sets are properly compiled and made available through the Ocean Data Portal (ODP) and the WMO Information System (WIS) using the required ISO-19115 profiles (*action*).
- (vii.) Referring to legacy recommendation 11, the Team invited its members to comply with the WMO Quality Management Framework (QMF) and quality management principles (*action*);

<sup>5</sup> HMEI: Association of Hydro-Meteorological Equipment Industry

<sup>6</sup> IOCCP: International Ocean Carbon Coordination Project of IOC

<sup>7</sup> GO-SHIP: The Global Ocean Ship-Based Hydrographic Investigations Programme

- (viii.) Referring to legacy recommendation 12, the Team invited the satellite data telecommunication system operators used for the collection of ship-based observations to participate in the international forum of users of satellite data telecommunication systems for environmental use once established (action);
- (ix.) Referring to legacy recommendation 14, the Team agreed that organizing regular PMO workshop was an efficient mean of realizing the JCOMM Partnerships for New GEOSS Applications (PANGEA) concept (*action*);

#### 3. SHIP FLEETS

- 3.0.1 In general, most current operational ship fleets contributing marine meteorological and oceanographic observations to WMO and IOC applications fall within the scope of the Voluntary Observing Ship Scheme (VOS) Panel (VOSP), the Ship of Opportunity Programme (SOOP) Implementation Panel (SOOPIP), or sub-programmes such as the Automated Shipboard Aerological Programme (ASAP), and the SOT Associated Programmes. The programmes are key to implementing and maintaining deployments in all ocean basins.
- 3.0.2 Appropriate spatial distribution of ship observations over the global ocean must be achieved in complement to other types of observing platforms (e.g. drifters) and requires smart and coordinated vessel recruitment strategies.
- 3.0.3 Ship recruitment strategies will be developed which optimize the expenditure of available resources, and which allow accurate and credible prediction of future resource requirements, and their relation to declared objectives (*action*).
- 3.0.4 Maps showing the status of the SOT fleets are provided in *Annex VII*.

## 3.1 Voluntary Observing Ship Scheme (VOS)

- 3.1.1 The Voluntary Observing Ship Scheme (VOS) primary responsibility is to fulfil marine meteorological data requirements expressed by the World Weather Watch (WWW) in terms of observational marine data that can be obtained from voluntary observing ships.
- 3.1.2 In recent years, the requirements of the Ocean Observing Panel for Climate (OOPC) of GOOS and GCOS have also been considered, especially through the VOS Climate Project (VOSClim), and its follow up integration of the VOSClim into the wider VOS.
- 3.1.3 The VOS Panel (VOSP), a sub-Panel of the SOT, is addressing the VOS implementation strategy and practical technical details.
- 3.1.4 The VOS Scheme is regulated through the chapter 6 The Voluntary Observing Ship Scheme of WMO Publication No. 471, Guide to Marine Meteorological Services.
- 3.1.5 In addition, specific instrument practices and methods of observations are detailed in the WMO Publication No. 8, Guide to meteorological instruments and methods of observations.
- 3.1.6 Recruitment of these vessels is realized through an international network of Port Meteorological Officers (PMOs).
- 3.1.7 There are eight types of ships in the VOS:
  - (i) Selected ships;

- (ii) Selected AWS<sup>8</sup> ships:
- (iii) VOSClim (VOS Climate) ships;
- (iv) VOSClim AWS ships;
- (v) Supplementary ships;
- (vi) Supplementary AWS ships;
- (vii) Auxiliary ships;
- (viii) Auxiliary AWS ships.
- 3.1.8 Real-time data are distributed onto the Global Telecommunication system (GTS). The flow and treatment of non-real-time data is achieved through the Marine Climatological Summaries Scheme (MCSS, soon to be replaced by the Marine Climate Data System MCDS).
- 3.1.9 Details about the VOS Scheme, including description of the above classes of vessels, and VOS implementation strategy with general aims, specific aims and proposed actions can be found in JCOMM TR No- 4, Rev 2 The Voluntary Observing Ship Scheme, a framework document.
- 3.1.10 The following fleet objectives have been agreed upon for the VOS:

TABLE 1
Status of the VOS fleet with international goals

Fleet	Current number of ships	International Goal
VOS reporting regularly	1000°	No specific target (i.e. recruiting as many ships as practically possible)
VOS with electronic logbooks	2073	No specific target (i.e. recruiting as many ships as practically possible)
VOS with AWS Systems	241	500
VOSClim class ships	368	Annex IV

- 3.1.11 Specific actions include (from JCOMM TR No. 4):
  - (i) Encourage maritime Members, particularly those in the southern hemisphere, to recruit VOS that travel to data-sparse areas, such as vessels proceeding to the Antarctic, including Tourism ships, or making regular voyages across the central and south-eastern Pacific Ocean (*action*);
  - (ii) Encourage the use of hull-attached temperature sensors for the measurement of sea-surface temperature (*action*);
  - (iii) Encourage the automation of observations and reporting (*action*);
  - (iv) Investigate with real-time monitoring centres, the value of including the height or depth of observed parameters (*action*);
  - (v) Prepare comprehensive guidance on observing procedures to vessels of the VOS to help standardize observing practices among national observing fleets (*action*);
  - (vi) Monitor observations in real-time and drawing to the attention of the appropriate

<sup>8</sup> AWS: Automatic Weather Station

<sup>9</sup> Approximate number of ship reporting at least once per day

Members any deficiencies in accuracy (action);

- (vii) Extend real-time monitoring systems to cover all variables required for surface flux calculations (*action*);
- (viii) Encourage more recruitment of VOSClim class vessels (e.g. following the example of the UK which upgraded ships to the VOSClim standard) (*action*);
- (ix) Derive an acceptable standard scale of Beaufort wind speed equivalents (action);
- (x) Organize training seminars and conferences for Port Meteorological Officers every 3-4 years (*action*);
- (xi) Encourage national award schemes to ships and or ships' officers as recognition for high standards in taking, recording and reporting observations (*action*);
- (xii) Keep under review the flow of meteorological data from ships to ensure the most efficient method of providing world-wide climatological data to users (*action*);
- (xiii) Keep Members informed of advances in technology in the taking and transmission of ships' observations by means of technical notes and similar publications (*action*);
- (xiv) Encourage Members to submit each quarter, all metadata that are required in WMO Publication No. 47 (*action*);
- (xv) WMO to maintain an up-to-date listing of all VOS ships, name, call sign, country of recruitment etc. so that a PMO may know the status of a ship before visiting it (*action*);
- (xvi) Encourage PMOs to collect INMARSAT C numbers at recruitment in the event that contact with the ships is necessary to check an observation, advise on correct coding procedures or request additional observations in storm or Tropical Cyclone conditions (action);
- (xvii) WMO to maintain an up-to-date list of INMARSAT Land Earth Stations (LES) that accept observations free of charge to the ship, as well as the special access codes required to lodge ship's weather reports with LES (*action*);
- (xviii) Encourage all research vessels to transmit meteorological observations in real-time (*action*); and
- (xix) Organize an international meeting with active participation of the World Meteorological Organization (WMO), the International Maritime Organization (IMO), the International Chamber of Shipping (ICS) and the Intergovernmental Oceanographic Commission (IOC) of UNESCO to emphasize the importance of VOS observations (*action*).
- 3.1.12 Some additional recommendations can be found in the OceanOBS'09 Community White Paper by Kent *et al*, the Voluntary Observing Ship Scheme<sup>10</sup> (*action*).

<sup>10</sup> https://abstracts.congrex.com/scripts/jmevent/abstracts/FCXNL-09A02a-1664333-1-cwp4a07\_rev1.pdf

#### 3.2 Ship of Opportunity Programme

- 3.2.1 The Ship Of Opportunity Programme (SOOP) primary responsibility is to fulfil upper ocean data requirements expressed by the Ocean Observing Panel for Climate (OOPC) of GOOS and GCOS in terms of observational oceanographic data that can be obtained from ships of opportunity.
- 3.2.2 The SOOP Implementation Panel (SOOPIP), a sub-Panel of the SOT, is addressing the SOOP implementation strategy and practical technical details.
- 3.2.3 Instruments involved are primarily Expendable Bathy thermographs (XBT) but also include to a lesser extend expendable Conductivity, Temperature and Depth probes (XCTD), ThermoSalinoGraphs (TSG), Acoustic Doppler Current Profilers (ADCP), Conductivity, Temperature, and Depth observing systems (CTD), and Partial pressure of  $CO_2$  (p $CO_2$ ) observing systems. Data management is provided by the Global Temperature and Salinity Profile Programme (GTSPP) and data shared in real-time at no cost.
- 3.2.4 During the period 1999 to 2009, the SOOPIP has been following the recommendations from the 1999 OOPC Upper Ocean Thermal Review (UOT<sup>11</sup>) which considered other types of instruments providing in situ temperature profiles (e.g. Argo profiling floats, TAO moorings). As the Argo profiling float programme was developed and provided for low density upper ocean thermal profiles uniformly distributed over the world ocean, the Low Density XBT (LDX) was abandoned, and efforts were made to develop the XBT programme on Frequently Repeated (FRX<sup>12</sup>) and High Density (HDX<sup>13</sup>) modes for systematic upper ocean measurements. This climate-specific subset was build to a designed global network of 51 lines (Table 2) to provide high-accuracy measurements of the upper ocean thermal structure. Operating these 51 lines at the required sampling requires making 37000 XBT profiles per year, and reporting them on the GTS.
- 3.2.5 The oceanic data from the Ship of Opportunity Programme (SOOP) have been the foundation for understanding long-term changes in upper ocean heat content.

TABLE 2

Types of XBT lines, international goal, and current status

Type of XBT lines	Current number of lines	International Goal
High resolution XBT lines	24	17
Frequently repeated XBT lines	22	23
Lines operated in both modes	10	11

3.2.6 The SOOPIP is now working along the lines of the recommendations described in the OceanOBS'09 Community White Paper by Goni *et al*, the Ship of Opportunity Programme<sup>14</sup>. Action O25 of the GCOS Implementation Plan (GCOS-138) is calling to sustain the Ship-of-Opportunity XBT/XCTD transoceanic network with about 40 sections. An XBT Science Team was

12 Frequently Repeated lines (FRX) lines are mostly located in tropical regions to monitor strong seasonal to inter-annual thermal variability in the presence of intra-seasonal oscillations and other small scale geophysical noise. The lines typically run almost north/south, and cross the equator or intersect the low latitude eastern boundary. They are intended to capture the large scale thermal response to changes in equatorial and extra-equatorial winds. Sampling is ideally on an exactly repeating track to allow separation of temporal and spatial variability, although some spread is possible. The lines are (ideally) covered 18 times per year with an XBT drop every 100 to 150 km. An extra XBT is dropped at the 200m depth contour when crossed if possible. Volunteer observers on merchant ships do the sampling.

<sup>11</sup> see http://www.brest.ird.fr/soopip/thermal\_review.html

<sup>13</sup> High Density lines (HDX) lines are those whose sampling criteria require boundary-to-boundary profiling, with closely spaced XBTs to resolve the spatial structure of mesoscale eddies, fronts and boundary currents. Probe spacing is typically 10-50 km. Time-series of HRX lines are as long as 13 years in the case of PX6 (Auckland-Suva). The repetition frequency is about four times per year. In most cases, a technician or scientist on board the ship makes measurements.

<sup>14</sup> https://abstracts.congrex.com/scripts/jmevent/abstracts/FCXNL-09A02a-1674371-1-cwp1674371.pdf

formed to look at these recommendations and derive proper implementation strategy. The current XBT line responsibilities of SOOPIP participants are listed in *Annex V*.

#### 3.3 Automated Shipboard Aerological Programme (ASAP)

- 3.3.1 The Automated Shipboard Aerological Programme (ASAP) provides data that are of vital importance to the Numerical Weather Prediction and is a cost-effective source of baseline upper-air data from the oceans in areas where such data cannot be obtained from AMDAR<sup>15</sup> systems, which are seen as complementary. As part of the global observing system, ASAP data can be used to support many applications, including global climate studies.
- 3.3.2 The original ASAP system was developed as a modular 'containerized' unit that could be quickly installed on, or removed from, a host ship. The system was completely housed within a specially modified standard 6.1 metre (20 foot) shipping container. This container included all necessary electronics and antennas, the balloon launching system, stowage for consumable supplies such as helium, balloons and sondes, and adequate operator workspace. It only required a suitable open deck space and connection to the ship's power supply. The capital cost of the containerized ASAP system was found to be equal to or less than that for a new land-based aerological sounding station.
- 3.3.3 Containerized ASAP systems met their original design concepts and had the advantage that they could relatively easily be transferred from one ship to another. However, finding suitable ships with non-obstructed and easily accessible deck space can be difficult. Furthermore, the extra costs incurred in the maintenance of the container and its peripheral equipment, such as air conditioners and mechanical launching systems, are often restrictive.
- 3.3.4 In recent years an alternative system configuration, known as a 'distributed' system, has been developed to expand the versatility of the ASAP concept. Distributed systems are essentially limited to the required electronics which are installed in existing ship spaces accessible to the operator, usually on the bridge or nearby.
- 3.3.5 Manual or remote launching techniques are employed and the consumable supplies are stored in an appropriate onboard space. Alternatively a 3.05 metre (10 foot) container is now often used for both launching and stowage purposes.
- 3.3.6 Several impact studies confirm the positive impact of ASAP soundings on Numerical Weather Prediction (NWP). According to such studies, the SOT agreed that even small ASAP fleets can help to mitigate the impact of extreme weather. The SOT encouraged its members to investigate potential co-operations with other Met Services to set up and operate ASAP stations on board merchant vessels in line service (*action*).
- 3.3.7 The number of ships which routinely provide upper air soundings on the GTS throughout the year is about 20 worldwide. Occasionally there are some research vessels which perform soundings during certain research campaigns. But these activities are usually limited to some weeks. Some Naval ships also perform occasional soundings.
- 3.3.8 Presently there are two significant ASAP programmes: The EUMETNET<sup>16</sup> ASAP programme (E-ASAP) with 12-18 ships in 2009-2010, and the Japanese programme with 5 ASAP stations on research ships. Since the Japanese fleet was reduced to 2 ships in 2010, E-ASAP is currently the only considerable fleet worldwide.
- 3.3.9 The SOT agrees that Research Vessels (RV), and navy ships should be more often used as platforms for the making of ASAP soundings, and their data reported on GTS. Wind profiler data should also be of value and could be investigated. Collaborations between meteorological services

\_

<sup>15</sup> Aircraft Meteorological Data Relay

<sup>16</sup> EUMETNET: Network of European Meteorological Services

are also encouraged to set up and operate ASAP stations on board merchant vessels in line service (action).

- 3.3.10 The ASAP programme is focusing on the following issues:
  - To work effectively with countries adjacent to data-sparse ocean areas to find potential ASAP operators with routes through these areas (action);
  - To encourage joint ventures to implement new ASAP observing programmes (action);
  - To continuously analyze, evaluate and implement more cost-effective means to communicate ASAP data (action);
  - To provide advice and assistance to new ASAP operators (action);
  - To improve efficiency in communicating data (action);
  - To design more robust, automated and deck-based launching devices (*action*).

#### 3.4 SOT Associated Programmes

3.4.1 The SOT is working in close association with the following project:

# The International Ocean Carbon Coordination Project (IOCCP)<sup>17</sup>

- 3.4.2 The IOCCP, co-sponsored by UNESCO/IOC and the Scientific Committee on Oceanic Research (SCOR), promotes the development of a global network of ocean carbon observations for research through technical coordination and communications services, international agreements on standards and methods, and advocacy and links to the global observing system.
- 3.4.3 The current IOCCP goal for ship-based surface pCO<sub>2</sub> observations is to develop and implement a strategy that is comprised of a well-planned integrated global network of surface ocean carbon measurements, sampling at monthly or higher timescales. There are two issues, which the IOCCP would like to address within the JCOMM SOT context:
  - 1. Obtaining access to the ships poses a significant challenge. A more coordinated interaction with shipping companies is needed. Occasionally there are multiple entities involved in a vessel's management which makes it very difficult (and often frustrating for our industrial partners) to establish who has the authority in the instrument installation context. Access to geographically desirable platforms (SOOP, VOS) remains challenging because the ships only ply certain routes and also the routes often get cancelled, sometimes on a yearly basis which significantly decreases the cost efficiency of our efforts. The IOCCP will start a systematic gathering of the related information within the carbon community and will coordinate these efforts with other observational networks (action).
  - 2. The parameters most often measured on ships and moorings are pCO<sub>2</sub>, sea surface temperature and sea surface salinity. A considerable investment is needed in sensor development in order to add important ocean surface parameters, such as total dissolved inorganic carbon, total alkalinity, dissolved nutrients, dissolved oxygen and carbon isotopes to routine measurements curricula. Development of sensors and alternative platforms like drifters, wave riders, and robotic boats is also needed to reduce ship time (costs) and provide the spatial and temporal coverage needed to resolve the seasonal and inter-annual variability in carbon fluxes for all ocean basins.
- 3.4.4 IOCCP also makes Temperature and Salinity measurements from ships, and it would be desirable to establish a collaboration with the SOT to permit real-time distribution of these data on the GTS (*action*). For example, the distribution of data would be facilitated if SOT members would support the cost of transmitting these data from ship to shore, and assist in their automatic quality control, encoding in appropriate GTS formats, and real-time distribution on the GTS..SOT members are encouraged to consider making such a commitment.

<sup>17</sup> http://www.ioccp.org/

3.4.5 Some additional recommendations can be found in the OceanOBS'09 Community White Paper by Hood *et al*, Ship-based Repeat Hydrography: A strategy for sustained global program (*action*).

# The Shipboard Automated Meteorological and Oceanographic System (SAMOS) Project<sup>19</sup>

- 3.4.6 SAMOS aims to improve the quality of meteorological and near-surface oceanographic observations collected in-situ on research vessels (RVs). The SAMOS initiative currently focuses on meteorological and near-surface oceanographic data collected by the scientific instrument system permanently installed on RVs. The SAMOS data centre at the Florida State University (FSU) has recruited 34 RVs: 31 operated by the U.S. and 3 from the Australia's Integrated Marine Observing System (IMOS) project. Additional recruitment is underway in the U.S.
- 3.4.7 The SOT recognizes that, although the SAMOS initiative was not originally designed to provide meteorological and ocean observations to national oceanographic or meteorological services, the demand to have access to high-quality SAMOS data via traditional services (e.g., GTS) has grown. A plan is underway, in collaboration with the US VOS Programme, to select a subset of the RVs participating in SAMOS to develop and test procedures for placing SAMOS data on the GTS (*action*). Priority will be given to SAMOS vessels that are not currently distributing their data on GTS, or providing poor quality metadata information.
- 3.4.8 SAMOS data center personnel continue to create professional development programs for in-service marine technicians, in partnership with the NOAA<sup>20</sup> Earth System Research Laboratory (ESRL). These programs will focus on best practices and techniques for collection of marine meteorological observations on RVs to support ocean, atmosphere, and climate research. SAMOS welcomes SOT contributions to further develop and implement these programs (*action*).
- 3.4.9 Some additional recommendations can be found in the following OceanOBS'09 Community White Papers (*action*):
  - Smith *et al*, The Data Management System for the Shipboard Automated Meteorological and Oceanographic System (SAMOS) Initiative<sup>21</sup>.
  - Smith et al. Automated Underway Oceanic and Atmospheric Measurements from Ships<sup>22</sup>.

# The Ferrybox Project<sup>23</sup>

- 3.4.10 Ferrybox was developed as a partnership between scientists and the companies operating ferries in waters around the world. Many of the systems have been developed to support the requirements for both scientific and marine management data.
- 3.4.11 The FerryBox system has now reached maturity, having been proven over many yeas of operation at different sites. Worldwide, there are many activities involving FerryBoxes and other systems on ships of opportunities (e.g. 15 ships In Europe, and some in Japan and Australia). Most of these, however, are temporary activities and operated are on a voluntary basis. There is no sustained funding in order to get reliable and comparable data over longer time periods.
- 3.4.12 The monitoring of air-sea fluxes of carbon dioxide (CO<sub>2</sub>) by FerryBoxes has been coordinated through the International Ocean Carbon Coordination Project (IOCCP). It is important that this work is continued and expanded in shelf seas, where the contribution to the carbon budget is particularly difficult to predict from existing models (*action*). The FerryBox/VOS approach provides a unique way to monitor both the carbon import and export in shelf seas, and acidification

<sup>18</sup> https://abstracts.congrex.com/scripts/jmevent/abstracts/FCXNL-09A02a-1661346-1-cwp2A09.pdf

<sup>19</sup> http://samos.coaps.fsu.edu/html/index.php

<sup>20</sup> NOAA: National Oceanic and Atmospheric Administration

<sup>21</sup> https://abstracts.congrex.com/scripts/jmevent/abstracts/FCXNL-09A02a-1710333-1-cwp4c12.pdf

<sup>22</sup> https://abstracts.congrex.com/scripts/jmevent/abstracts/FCXNL-09A02a-1661876-1-cwp4a11.pdf

<sup>23</sup> http://www.ferrybox.org

in the coastal zone in a cost effective manner. Links are also being made with the OceanSCOPE<sup>24</sup> for the future.

- 3.4.13 It is recommended that FerryBox and other underway data are integrated in the *in-situ* Thematic Assemble Centre (TAC) of the European Union (EU) project MyOcean<sup>25</sup>. However, not all data owners are a member of the MyOcean consortium, as there are many of these activities related to research institutions. The provision of data from outside of the consortium is not fully clarified. Nevertheless, it is highly desirable for MyOcean applications that these data become available, at least in a delayed mode.
- 3.4.14 Consolidation of FerryBox systems into operational Marine Core Services (MCS) is feasible and should be considered quickly (*action*). This will promote the MCS, not only in terms of getting more data, but getting much more reliable data and a new dimension of chemical/biological information. In addition, there will be a high potential for evolution. A mechanism however must be found to sustain the funding of "routine measurements" in order to guarantee the long-term operation.

## The Global Ocean Ship-Based Hydrographic Investigations Programme (GO-SHIP<sup>26</sup>)

- 3.4.15 GO-SHIP is co-sponsored by the IOCCP and the Climate Variability and Predictability Program (CLIVAR), with the scientific objective of a sustained ship-based hydrography program with two closely linked components: (1) understanding and documenting the large-scale ocean water property distributions, their changes, and drivers of those changes, and (2) addressing questions of how a future ocean that will increase in dissolved inorganic carbon, become more acidic and more stratified, and experience changes in circulation and ventilation processes due to global warming, altered water cycle and sea-ice will interact with natural ocean variability.
- 3.4.16 A high priority for the new GO-SHIP program was to revise the 1994 WOCE<sup>27</sup> Hydrographic Programme manual. The GO-SHIP Repeat Hydrography Manual: A Collection of Expert Reports and Guidelines, provides detailed instructions for the high quality collection and analysis techniques of numerous ocean parameters. The goal of this effort is to promote standardized methods for a core set of parameters measured on the GO-SHIP hydrographic reference sections, although the hope is that the techniques described in this manual will be adopted by others wishing to make high quality measurements. JCOMM has highlighted the importance of the GO-SHIP revision of the 1994 WOCE Hydrographic Programme Manual. This was completed due to the efforts of expert authors and reviewers.
- 3.4.17 The GO-SHIP development plan for the period 2010 to 2015 is to start with the establishment of a Program Office and a Scientific Steering Committee; and reach agreements on benchmarks and timeframe for development. Network evaluation from CLIVAR decadal survey will have to be initiated as possible (2000-2010). Joint planning exercises based on network evaluation to prepare for the next decadal survey (Atlantic 2012-2014, Pacific 2015-2017, Indian 2017-2019) will also be initiated. A Data Management Committee will be established to propose a way forward for an international system of Data Assembly Centres and adopt or recommend standards for data calibration, Quality Control (QC), and metadata recording to be used for the next survey.
- 3.4.18 Surface weather observations can be made from ships participating in GO-SHIP using the SAMOS system. The SOT recommends that these observations should be distributed on the GTS (*action*).

<sup>24</sup> http://www.scor-int.org/Working\_Groups/wg133.htm

<sup>25</sup> http://www.myocean.eu.org/

<sup>26</sup> http://www.go-ship.org/

<sup>27</sup> WOCE: World Ocean Circulation Experiment

# The Scientific Committee on Oceanic Research (SCOR) Working Group 133 "OceanScope<sup>28</sup>"

- 3.4.18 OceanScope is a joint activity of the Scientific Committee on Oceanic Research (SCOR) and the International Association for the Physical Sciences of the Oceans (IAPSO), with the objective to develop the concept of the merchant marine vessel as a platform for integrated monitoring of the global ocean water column. Close cooperation between the shipping industries and ongoing physical, chemical, and biological programs will be needed to implement these objectives. A proposed OceanScope office will work with the shipping industry to identify vessels for various routes, arrange for single-point contacts between the vessel operator and instrument service people. All data will be forwarded to the user communities as quickly as possible. The report of the WG will soon be submitted to SCOR and IAPSO for review.
- 3.4.19 The SOT feels that it is important to build a future program also based on existing infrastructure and institutions, including the work of the SOT (*action*). It is desirable to present a unified voice of all actors in ocean observations from commercial ships to the shipping industry.
- 3.4.20 Efforts will continue by the SOT and the associated programmes to involve other ship operators in the work of the SOT, and to ensure, where appropriate, that their ship data are made available to the wider community, in near real-time if possible (*action*).

<sup>28</sup> http://www.scor-int.org/Working\_Groups/wg133.htm

#### 4. DATA COLLECTION, PROCESSING, AND EXCHANGE

- 4.0.1 The SOT is promoting the free an unrestricted exchange of the ship-based observations collected through the VOS, ASAP, and SOOP, in compliance with the WMO data policy (Res.  $40^{29}$  Cg-XII) and/or the IOC oceanographic data exchange policy (Resolution IOC-XXII- $6^{30}$ . The SOT is also working with the associated programmes to make their data available to the WMO and IOC applications in both real-time and delayed-mode.
- 4.0.2 The table below summarizes how the data from the VOS, ASAP, and SOOP data are collected, quality controlled, and made available to end users.

TABLE 3
Summary of how the data from the VOS, ASAP, and SOOP data are collected, quality controlled, and made available to end users

controlled, and made available to end users				
	VOS	ASAP	SOOP	
Data collection	<ul> <li>Inmarsat SAC41<sup>31</sup></li> <li>Iridium</li> <li>E-mail</li> <li>AIS<sup>32</sup> binary messages</li> </ul>	• Iridium	<ul><li>Inmarsat</li><li>Iridium</li></ul>	
Real-time distribution	<ul> <li>GTS: FM-13 XIV SHIP<sup>33</sup></li> <li>BUFR template for VOS data</li> </ul>	<ul> <li>GTS: FM 36–XI Ext.</li> <li>TEMP SHIP<sup>34</sup></li> <li>BUFR template for ASAP</li> <li>ASAP Monitoring</li> </ul>	<ul> <li>GTS: FM 63–XI Ext.</li> <li>BATHY<sup>35</sup></li> <li>BUFR template for XBT &amp; XCTD data</li> </ul>	
QC of operational data	<ul> <li>RSMC<sup>36</sup> Exeter</li> <li>VOSClim RTMC<sup>37</sup></li> </ul>	Centre (Météo France)  • ECMWF <sup>38</sup> monitoring for ASAP		
QC tools Delayed-mode	<ul> <li>Météo France</li> <li>IMMT<sup>39</sup></li> <li>PMOs visiting ships</li> </ul>	n/a n/a	n/a • ASCII & NetCDF <sup>40</sup>	
Delayed mode QC	<ul> <li>CMs, GCCs<sup>41</sup> using MQCS<sup>42</sup></li> <li>VOSClim DAC<sup>43</sup></li> </ul>	n/a	• GTSPP	
Archives Instrument/Platform metadata	<ul> <li>ICOADS<sup>44</sup></li> <li>WMO Publication No. 47<sup>47</sup> (and E-SURFMAR<sup>48</sup>)</li> </ul>	<ul> <li>NMHSs<sup>45</sup></li> <li>In development</li> </ul>	<ul> <li>WOD<sup>46</sup></li> <li>JCOMMOPS<sup>49</sup></li> </ul>	

<sup>29</sup> ftp://ftp.wmo.int/Documents/MediaPublic/Publications/Policy\_docs/508\_E.pdf

<sup>30</sup> http://www.iode.org/index.php?option=com\_content&task=view&id=51&Itemid=95

<sup>31</sup> http://www.wmo.int/pages/prog/amp/mmop/inmarsat\_les.html

<sup>32</sup> AIS: Automatic Identification System

<sup>33</sup> Report of surface observation from a sea station

<sup>34</sup> Upper-level pressure, temperature, humidity and wind report from a sea station

<sup>35</sup> Report of bathythermal observation

<sup>36</sup> RSMC: Regional Specialized Regional Centre

<sup>37</sup> RTMC: VOSClim Real Time Monitoring Centre (operated by USA)

<sup>38</sup> European Centre for Medium-Range Weather Forecasts

<sup>39</sup> IMMT: International Maritime Meteorological Tape format

<sup>40</sup> NetCDF: Network Common Data Format

<sup>41</sup> GCCs: Global Collecting Centres (operated by UK and Germany)

<sup>42</sup> MQCS: Minimum Quality Control Standard

<sup>43</sup> DAC: Data Assembly Centre

<sup>44</sup> ICOADS: International Comprehensive Ocean-Atmosphere Data Set (USA)

<sup>45</sup> NMHSs: National Meteorological and Hydrological Services

<sup>46</sup> WOD: World Ocean Database (USA)

<sup>47</sup> http://www.wmo.int/pages/prog/www/ois/pub47/pub47-home.htm

<sup>48</sup> E-SURFMAR: Surface Marine programme of the Network of European Meteorological Services, EUMETNET - http://esurfmar.meteo.fr/doc/vosmetadata/index.php

<sup>49</sup> http://www.jcommops.org/soop/soop\_report.html

#### 4.1 Making of observations

- 4.1.1 The making of observations can be performed in the following ways:
  - Manual observations
  - Fully Automated Systems such as Automatic Weather Stations (AWS)
- 4.1.2 The manual coding of shipboard observations has been greatly aided by the use of electronic logbook (e-logbook) software and by the increased availability of satellite communications on merchant ships. E-logbook software enables the manual entry of observations into a computer capable of encoding the observation into the required GTS code, and the automatic transmission of the data onto the GTS after a minimal level of automatic Quality Control has been performed. The e-logbook for example provides screen prompts to assist with data entry, calculates the true wind, MSL pressure and dew point, etc. The SOT is promoting the use of e-logbook software whenever manual observations are made (*action*).
- 4.1.3 Full guidance on the basic meteorological instruments suitable for use onboard ships making observations under the Voluntary Observing Ships Scheme, together with advice on methods of observations, is provided in the Guide to Meteorological Instruments and Methods of Observation (WMO-No. 8), Part II, Chapter 4, Marine observations. Some additional guidance is also given in WMO No. 471, Chapter 6.
- 4.1.4 The SOOP Operations Guide provides information on the making of XBT observations.

#### 4.2 Data Collection (ship to shore)

- 4.2.1 The SOT is promoting an increased use of high data rate satellite data telecommunication on-board ships (e.g. Iridium) (*action*).
- 4.2.2 VOS Operators are requested to use the list of approved "prST"<sup>50</sup> communication types when submitting their national VOS lists to WMO Publication No. 47 (*action*).

#### **INMARSAT**

- 4.2.3 Ship reports can be transmitted to an Inmarsat Land Earth Station (LES) which has been authorized to accept such reports. These reports should always be sent via Special Access Code 41 (or a national alternative) to ensure they are automatically routed to the Meteorological Service at no cost to the ship The NMS of the country operating the LES pays the cost of the ship-to-shore transmission in these circumstances. There are several LESs in each satellite footprint and they are listed, together with the area from which they will accept reports in WMO-No. 9, Volume D, Part B, Coastal Radio Stations Accepting Ships' Weather Reports. To place a limit on the costs incurred by an NMS, a LES may be authorized to accept reports only from ships within a designated area of ocean. These limits should be drawn to the attention of the relevant ship's officers when recruiting a ship under the Voluntary Observing Ships Scheme. The list of Inmarsat-C Land Earth Stations accepting Code 41 messages is provided on the WMO website<sup>51</sup>.
- 4.2.4 An increasing number of ships are now willing to use their Inmarsat systems to send their weather reports by email direct to the Meteorological Services. In such cases, however, the cost of the transmission will be incurred by the ship owner, so it must be ensured that they are willing to accept such costs. In addition, the Meteorological service must establish a secure system for the receipt and routing of the reports through their message switching systems.
- 4.2.5 Ship weather reports received at an a National Meteorological Centre (NMC) from INMARSAT Land Earth Stations (LES) and coastal radio stations should be assembled into

<sup>50</sup> See document of Pub47 at http://www.bom.gov.au/jcomm/vos/documents/pub47\_documentation\_version4.pdf; Code Table 1601, prST, Transmission system for sending weather reports.

<sup>51</sup> http://www.wmo.int/pages/prog/amp/mmop/inmarsat\_les.html

meteorological bulletins and transmitted over the GTS with minimum delay. Some Centres transmit a bulletin of available ship weather reports every 15 minutes. Because ship weather reports are a vital input to a variety of forecast models runs, it is important that these data from different parts of the world are received with minimum delay.

#### Service Argos

4.2.6 Service Argos is a system for the receipt of data from automatic weather stations by orbiting satellites, and has been used for many years to collect data from drifting buoys and profiling floats. The data are sent from the satellite to ground stations for processing and distribution on the GTS.

#### Other satellite data telecommunication providers

4.2.7 There are now private satellite data telecommunication service providers that offer the possibility to collect ship observations via specific satellite systems (e.g. Iridium). The data can be transmitted in free format to shore, and the Member recruiting the ship will be responsible for converting the raw data to geo-physical units, and applying the necessary quality control procedures before disseminating the data on the GTS.

#### 4.3 Instrument and ship metadata

- 4.3.1 There has been an increasing demand for instrumental metadata in recent years to serve a number of applications, and climate studies in particular. VOS metadata are essentially collected through the WMO Publication No. 47 (Pub47<sup>47</sup>) and details can be found in JCOMM TR-No. 4, WMO No. 471, Chapter 6, and in the document describing the format of Pub47.
- 4.3.2 The metadata from some of the ASAP and SOOP ships also being recruited as VOS ships are also recorded in Pub47.
- 4.3.3 A specific metadata collection scheme is currently being designed for the ASAP ships and instruments (*action*).
- 4.3.4 Metadata for SOOP ships are collected via JCOMMOPS and made available from its website<sup>49</sup>.

#### 4.4 GTS distribution of the data

- 4.4.1 The GTS distribution of the data is performed from shore after some data processing, quality control, and encoding of the observations received from the ships using satellite data telecommunication systems (e.g. using Inmarsat SAC41<sup>51</sup>, email or some other commercial satellite service). The GTS codes used for the distribution of the data are listed in Table 3 above. In addition, Thermosalinograph (TSG) data are reported on GTS using FM 62-VIII Ext. TRACKOB<sup>52</sup>.
- 4.4.2 The SOT is making efforts to transition to Table Driven Codes, and FM 94–XIV BUFR<sup>53</sup> in particular (*action*). For that purpose, the following BUFR templates have been proposed as detailed in Table 4 below.

Report of marine surface observation along a ship's track

<sup>53</sup> Binary Universal Form for the Representation of Meteorological Data

# TABLE 4 BUFR Templates in use for ship-based observations

Template Templates in use i	Use	Status & comment(s)
B/C10 - Regulations for reporting SHIP data in TDCF (TM308009)	Traditional VOS data	Operational. The use of the B/C10 could be regarded as a first practical step to ensure migration to BUFR for the VOS data.
B/C25 - Regulations for reporting TEMP, TEMP SHIP, TEMP MOBIL data in Table Driven Code Form (TDCF) (TM309052)	Traditional ASAP data	Operational
Synoptic reports from sea stations suitable for SHIP observation data from VOS stations	VOS data and metadata	In validation. Using this BUFR template for VOS data is recommended as far as practicable (instead of B/C10), since it includes many metadata fields that are most useful to the end users (e.g. anemometer height).
New BUFR template for XBT Temperature Profile data, version 9.3	XBT data and metadata	updated in June 2010; in validation Reflects the requirements for GTS distribution of XBT data and metadata well. However, formal validation of the Template by the CBS is still pending.
TRACKOB data (TM308010)	TSG data and metadata	Operational
EUCOS <sup>54</sup> template for radiosonde data with geopotential height as the vertical coordinate	ASAP data from E-ASAP	In validation

- 4.4.3 Collaboration between the SOT, the DBCP, and the DMPA Task Team on Table Driven Codes (TT-TDC) has been quite effective on GTS coding issues, and changes have been proposed to the XBT/XCTD, and VOS BUFR templates. The TT-TDC is now looking at BUFR common sequences that are needed to report oceanographic and meteorological information from marine platforms, including required metadata.
- 4.4.4 The WMO Commission for Basic Systems (CBS) has recommended that the observation practice elements of the Manual on Codes be identified and passed to the OPAG-IOS for inclusion in observing standards documentation. The SOT requested the Task Team on Instrument Standards to look at those ship-based related practices elements, identify appropriate publication(s) to which the identified observation practices should be relocated, and make recommendations to the CBS as appropriate (*action*).

The SOT has proposed the following plan (Table 5) for the migration of VOS data distribution to BUFR:

\_

<sup>54</sup> EUCOS: EUMETNET Composite Observing System

# TABLE 5 CBS Migration to Table Driven Codes plan for VOS data

ozo mgradon to rabio zinton obaco pian ioi voo aata			
Time frame	Action	By	
2011 – 2012	Validation of BUFR template for VOS data	candidate operational centres	
July – Dec. 2011	Software developments by SOT members for the adaptation of national data processing systems to permit the encoding of BUFR reports for VOS data; and beginning of operational distribution of VOS reports in BUFR format	SOT members	
2012	Transition period where the VOS data will be distributed in both FM-13 SHIP and FM-94 BUFR format	SOT members	
End of 2012	Migration to BUFR completed, and stopping of GTS distribution of VOS data in FM13 SHIP format	SOT members	

#### Preservation of VOS data

4.4.5 The Expert Team on Marine Climatology (ETMC), at its third session (ETMC-III), established an *ad hoc* group to prepare a report on the Preservation of Voluntary Observing Ship (VOS) Data as Reported at Three Levels<sup>55</sup>. Based on the group's recommendations, the SOT agreed with the following:

#### 4.4.6 Regarding Observing practices and the shipboard recording of observations (*action*):

- i. The SOT agreed to continue to advocate for improved "best practices" and archival policies by WMO in terms of (a) publication maintenance (e.g. updating through the use of supplements), and (b) historical publication preservation.
- ii. The SOT endorsed continuing efforts by NOAA's Climate Database Modernization Program (CDMP) and related international initiatives, e.g. RECovery of Logbooks And International Marine data (RECLAIM; Wilkinson et al. 2010) and Atmospheric Circulation Reconstructions over the Earth (ACRE), to rescue and make publicly available historical national and international documentation related to VOS observing practices.
- iii. The SOT emphasized the importance to marine climatology of safeguarding old (expired) elogbook documentation, formats, and software.
- iv. The SOT emphasized again the importance of the rescue of historical buoy and ODAS metadata, which may be at risk of permanent loss due to media degradation, organizational changes, etc. The Team invited its members, and DBCP members to make sure that those metadata are properly rescued

#### 4.4.7 Regarding the transmission of observations in real-time from ship to shore (*action*):

- i. The SOT agreed to liaise with the E-SURFMAR's VOS Technical Advisory Group (VOSTAG) and in the view to reconcile the different views and methods. It is recommended to limit the number of ship to shore transmission formats that are used by SOT members, and to provide proper documentation on such format at a central location, preferably JCOMMOPS.
- ii. The SOT agreed that it would be acceptable to continue the informal use of an FM 13-like code (i.e. essentially assuming "ownership" of the code after WMO/CBS officially discontinues it, and thus including the potential for future expansions and modifications) as a useful component of the proposed solutions.

At the ETMC-III meeting it was recognized that, with respect to the preservation of the real-time data, there are three different levels of observations (A) Observing practices and the recording of the observations on-board the ship; (B) Transmission of the observations in real-time from ship to shore. While it was not proposed to standardize the format(s) used for the transmission of VOS data from ship to shore, ETMC felt that it would be useful to provide guidance regarding the elements that should be transmitted, on a variable-by-variable basis; and (C) Transmission of the observations in real-time onto the GTS in BUFR format.

- iii. The SOT requested the Task Team on Instrument Standards to liaise with the ETMC ad hoc group in the view to make further recommendations to the SOT at its Seventh Session.
- 4.4.8 Regarding Real-time GTS transmission of observations in BUFR format (*action*):
  - i. The SOT strongly endorses the adoption of features of the new VOS BUFR template that supports the recommendations from the JCOMM Data Management Strategy, including for BUFR to "more fully incorporate JCOMM considerations, including software reliability, human readability, and the archival and exchange of historical and delayed-mode data in its originally reported form." The SOT requested the DMPA Task Team on Table Driven Codes to address these issues.
  - ii. The SOT agreed that it should seek to better connect all JCOMM-related groups that currently work on this problem and try to reach a consensus, as well as designating clear leadership (e.g. possibly to TT-TDC). Expanded use of modern electronic collaboration systems (e.g. Google Docs, ThinkFree, etc.) could potentially be very useful and speed up the results.

## 4.5 Ship masking issue

- 4.5.1 The "ship masking" issue relates to ship owners and masters' concerns with regard to data exchange, because ship call signs and position data eventually appear on some public web sites. This issue is primarily related to the Voluntary Observing Ship (VOS) Scheme, but not exclusively. Ship operators justify their concerns because of acts of piracy in certain regions, and because of commercial competitiveness (e.g. fisheries). To address these concerns, the use of ship's call sign masking schemes for the data distributed on the GTS have been approved by the WMO Executive Council under certain conditions. See background information in this issue in *Annex IX*.
- 4.5.2 Japan and USA have implemented masking schemes according to Resolution 27 (EC-LIX) whereby the ship's identification is replaced by the letters "SHIP" in the GTS FM 13-XIV SHIP reports, and put in place parallel distribution systems with restricted access to GTS reports containing the unmasked ship's identification. Other Members, such as Australia, and European countries participating in E-SURFMAR have implemented masking schemes where the ship's call sign is replaced by a unique alphanumeric identity allocated nationally, and consistent with the recommendations from the Ship Observations Team. Details about those masking schemes can be obtained from the WMO Secretariat. Following the recommendations from SOT-IV, the JCOMM *in situ* Observing Platform Support Centre (JCOMMOPS) was asked to develop and implement a secured database to cross reference masked call signs (MASK<sup>56</sup>) with unmasked call signs (REAL<sup>57</sup>).
- 4.5.3 Members/Member States have been invited (i) to upgrade their data processing and quality monitoring systems according to the various schemes that have been put in place, and (ii) to provide the WMO Secretariat with information regarding their national activities and needs in terms of quality monitoring for VOS data and climate studies based on VOS data, and to nominate a focal point for each of those activities requiring access to the JCOMMOPS database of MASK/REAL call signs. The nominated focal points are provided with access codes for accessing the database.
- 4.5.4 The SOT also established a Task Team on Callsign Masking and Encoding for progressing this issue and for seeking adoption of a universally accepted solution (*action*). It is currently working at proposing to encrypt the ship's identification within BUFR reports to be

<sup>56</sup> MASK: the ship's call sign is masked using a unique identification number in place of the real ship's call sign in FM-13-XI Ext. SHIP reports that are distributed on the GTS. This unique identification number is allocated nationally or regionally. Allocation of unique numbers is coordinated regionally in case a group of countries from a region agrees to use the same scheme. The name of the NMHS recruiting country (i.e. not the country of the ship's registration) can be part of the masked call sign. To avoid confusion with ODAS and buoy numbers, the unique Identification Numbers should start with an alphabetic letter.

<sup>57</sup> REAL: The actual (real) ship's call sign is used in FM-13-XI Ext. SHIP reports that are distributed on the GTS.

distributed on the GTS, and to provide only the legitimate users of the data with the decrypting keys.

#### 4.6 Collection of delayed mode VOS data

- 4.6.1 Under the Marine Climatological Summaries Scheme (MCSS), delayed mode VOS data formatted in the International Marine Meteorological Tape-format (IMMT) are collected by the two Global Collecting Centres (GCCs) in Germany and the United Kingdom through a network of Contributing Members (CMs). CMs are required to apply Minimum Quality Control Standard (MQCS) before submitting the data to the GCCs. It is recommended that all CMs record observations in IMMT-4 format and apply MQCS-6 quality control checking to make use of increased coding capabilities. All CMs are encouraged to submit their observations, and if their ships do not record in a logbook, they should submit their MQCS checked GTS data. This will give Responsible Members (RMs) the opportunity to check data with higher quality control for their archives and further processes.
- 4.6.2 The two GCCs were established in 1993 through Recommendation 11 (CMM-XI) to: (i) collect all marine climatological data observed worldwide; (ii) ensure that minimum quality control procedures are applied; (iii) generate complete and duplicate global data sets; and (iv) provide these data sets to the Responsible Members under the MCSS. The GCCs ensure these data meet the Minimum Quality Control Standards (MQCS) and, four times a year (at the beginning of April, July, October and January), re-distribute the data to the eight RMs. It is important that the GCCs work in close co-operation and apply identical procedures. This ensures that even in the event one centre fails, the data flow can continue unaffected.
- 4.6.3 The eight RMs (Germany; Hong Kong, China; India; Japan; Russia; the Netherlands; UK; and the USA) are assigned a specific area of responsibility for which they are to manage and archive delayed mode VOS data. Any queries/data requests regarding these areas are to be directed to the appropriate RM.
- 4.6.4 The MCSS is undergoing a substantial modernization process to include sources of marine meteorological and oceanographic data in addition to the VOS data, and it is expected that the MCSS will eventually become obsolete and replaced by a JCOMM Marine Climate Data System (MCDS); the SOT should play an active role in its development (*action*).
- 4.6.5 The SOT and the associated programmes will actively encourage all ship operators to forward their data to one or other of the responsible global archives (*action*).

#### 4.7 Monitoring of VOS data

- 4.7.1 The Regional Specialized Meteorological Centre (RSMC) of the United Kingdom Metoffice in Exeter is acting as CBS Lead Centre for monitoring the quality of surface marine observations, including therefore VOS data distributed onto the Global Telecommunication System. It routinely produces monthly and biannual quality reports as well as providing essential feedback to VOS operators regarding the quality of the data delivered by VOS ships.
- 4.7.2 The Met Office (RSMC Exeter) compiles and distributes lists of ships that have produced suspect observations each month. The lists are also available via the Met Office web site<sup>58</sup>. The SOT routinely reviews and agrees on the monitoring criteria that are used by the RSMC Exeter (see <u>Annex X</u> for the current criteria). National VOS Programme Managers should ensure that the monthly monitoring statistics and the VOSClim suspect list from the UK Metoffice are provided to PMOs for immediate action as necessary (**action**).
- 4.7.3 The Met Office also produces monthly lists of monitoring statistics for all VOS. To maintain up to date lists of ships, the Met Office uses the latest data downloaded from the online

<sup>-</sup>

E-SURFMAR VOS Metadata database, as well as the latest WMO Pub47 data. In addition, it uses the masked call sign data available from the JCOMMOPS FTP site<sup>59</sup>.

- 4.7.4 Timeliness information for VOS reports received at the Met Office is also made available from the observation monitoring web site<sup>60</sup> in graphical format. Nowadays, the majority of ship reports continue to be received promptly, with over 50% received within 15 minutes and 90% within 60 minutes of the observation time. Timeliness information for individual ships is also available from the website.
- 4.7.5 The Met Office had made its annual VOS ranking scheme results available on its website for all VOS. The scheme ranks the VOS ships in terms of the timeliness, quantity and quality of their reports. This has been used to assess the annual performance of UK VOS and for determining which individual ships should be presented with awards.
- 4.7.6 E-SURMFAR is also making quality monitoring tools available to the VOS community.
- 4.7.7 VOS Operators are encouraged to become familiar with the UK Metoffice and E-SURFMAR quality monitoring tools, and use them as appropriate. In particular, noting that the E-SURFMAR tools can reference a particular ships, VOS operators should check the metadata of their VOS ships within the E-SURFMAR database and make changes directly if necessary, or submit corrected Pub47 metadata to WMO. (*action*).
- 4.7.8 Additional monitoring about the status of the VOS fleet is provided by JCOMMOPS (*Annex VII*).

#### 4.8 Monitoring of VOSClim data

- 4.8.1 The Real-Time Monitoring Centre (RTMC) for the VOSClim project is also operated by the Met Office, United Kingdom. The RTMC produces monthly suspect lists and monitoring statistics for all VOSClim class ships using the ship lists maintained on the VOSClim website and the criteria shown in <u>Annex X</u>. VOSClim suspect lists are distributed to the JCOMMOPS mailing lists (PMO and VOS). VOSClim ships' observations and the associated co-located model data are also transferred to the VOSClim Data Assembly Center (DAC<sup>61</sup>).
- 4.8.2 The US NOAA National Climatic Data Centre (NCDC) acts as the Data Assembly Centre (DAC) for the VOSClim fleet. NCDC maintains several archives in support of the VOSClim fleet and hosts a web presence for access to project information and data. The archive consists of three data streams:
  - GTS near-real time collection of ship observations
  - BUFR ship observations plus model fields
  - GCC Global Collection Centres delayed mode ship observations
- 4.8.3 VOSClim observations from all streams are captured based on the most current ship list<sup>63</sup> available. Ship observations are transmitted over the Global Telecommunication System (GTS) under a variety of WMO bulletin headers. BUFR<sup>64</sup> ship observations are transmitted daily via GTS under WMO abbreviated header "IZZX40" from the United Kingdom Met Office.
- 4.8.4 The DAC reports each quarter to the Global Collecting Centres (GCCs) on the number of delayed mode VOSClim observations parsed from the delayed mode files distributed to the RMs. This information is used in the GCC annual reports.

<sup>59</sup> ftp://mask2real:vosmask@ftp.jcommops.org/mask2real.csv

<sup>60</sup> http://research.metoffice.gov.uk/research/nwp/observations/monitoring/marine/TOR/index.html

<sup>61</sup> http://www.ncdc.noaa.gov/oa/climate/vosclim/vosclim.html

<sup>62</sup> http://www.ncdc.noaa.gov/oa/climate/vosclim/vosclim.html

 $<sup>63\</sup> http://www1.ncdc.noaa.gov/pub/data/vosclim/vosclimshiplist.xls$ 

<sup>64</sup> BUFR: Binary Universal Form for the Representation of Meteorological Data

- 4.8.5 All observations are decoded into the International Maritime Meteorological Archive (IMMA) format<sup>65</sup> and placed on the project web site<sup>62</sup>.
- 4.8.6 Data access is available in text file format and anonymous FTP. The text files are stored on an FTP server divided by data source, year, and month. This simpler access is easier to maintain by the DAC and supports automated download of data. The URL for web access allows viewing of the data directly by any browser. For an automated download, the data are available on an anonymous FTP site. In either location, separate folders exist for each year beginning with 2001. Also available for download from the FTP site is the VOSClim Ship List in MS Excel format; award pictures; ship pictures; and the statistics and suspect ship reports.

### 4.9 Monitoring of ASAP data

- 4.9.1 ASAP monitoring determines the operational performance and data quality of the ASAP. It is achieved through the following activities:
  - ASAP monitoring by the European Centre for Medium-Range Weather Forecasts (ECMWF). ECMWF monitors the ASAP data on a daily and monthly basis.
  - The ASAP Monitoring Centre was established by Météo France, as agreed at the Seventh Session of the former ASAP Co-ordination Committee in 1995. Since that time, Météo France has routinely provided annual monitoring report on behalf of the ASAP. Quarterly monitoring reports have been provided by Météo France since 2009 and included in SOT annual reports. The quarterly frequency is more appropriate to give to the ASAP operators the opportunity to correct quickly difficulties in the data dissemination.
- 4.9.2 According to the monitoring report, the quality of the ASAP reports is generally of a high standard, with only a small percentage of erroneous data. Few corrupted call signs can be seen from time to time. The SOT has recommended the following:
  - (i) ASAP ship operators should be very careful about setting their software to prevent incorrect positioning of the launching point (*action*).
  - (ii) ASAP ship operators should try to update their transmission systems in order to be able to transmit high-resolution BUFR messages (*action*).
- 4.9.3 Additional monitoring about the status of the ASAP fleet is provided by JCOMMOPS (*Annex VII*).

#### 4.10 Monitoring of SOOP data

- 4.10.1 The Global Temperature and Salinity Profile Programme (GTSPP<sup>68</sup>) is a joint program of the International Oceanographic Data and Information Exchange committee (IODE) and JCOMM with the following objectives:
  - Provide a timely and complete data and information base of ocean temperature and salinity profile data of known and documented quality.
  - Implement data flow monitoring systems for improving the capture and timeliness of real time and delayed mode data.
  - Improve and implement agreed and uniform quality control and duplicates management systems.
  - Facilitate the development and provision of a wide variety of useful data, analyses, and information products to clients.

<sup>65</sup> http://www.ncdc.noaa.gov/oa/documentlibrary/vosclim/R2.5-imma\_short.pdf

<sup>66</sup> http://www.ncdc.noaa.gov/oa/climate/vosclim/vosclimdata.html

<sup>67</sup> ftp://ftp.ncdc.noaa.gov/pub/data/vosclim (anonymous FT site)

<sup>68</sup> http://www.nodc.noaa.gov/GTSPP/

- 4.10.2 GTSPP takes all Temperature and Salinity profile data into account, including XBTs from SOOP ships, Argo data, tropical moored buoy data, and some CTDs (Conductivity, Temperature and Depth) (e.g. profiles derived from marine mammals). GTSPP contributes to the JCOMM Observations Programme Area metrics by providing required information on Temperature and Salinity profile data.
- 4.10.3 GTSPP also collaborates with the WOD (World Ocean Database) and CCHDO (CLIVAR & Carbon Hydrographic Data Office) in support of Argo reference data set. GTSPP is working with the IODE Ocean Data Portal (ODP) project to make the GTSPP data available at ODP's Web site<sup>69</sup>, and collaborates with NOAA's Environmental Research Division's Data Access Program (ERDDAP) to make the data available via the web<sup>70</sup>.
- 4.10.4 There is a need for ongoing Scientific QC of the global collection of upper ocean temperature data. Funding limitations, however, might restrict the quality of the data archived by the National Oceanographic Data Center (NODC). In the WOCE period, the NOAA Atlantic Oceanographic and Meteorological Laboratory (AOML, USA) (Atlantic Ocean), the Scripps Institution of Oceanography (SIO, USA) (Pacific Ocean) and the Commonwealth Scientific and Industrial Research Organization (CSIRO, Australia) (Indian Ocean) performed Scientific-standard QC of all Upper Ocean Thermal data in their respective ocean basins. They currently provide high quality QC of their own data stream, unfortunately leaving many profiles in the data base of questionable quality. The SOT therefore encourages national funding bodies to consider on-going funding of this QC as a high priority because of the importance of this data globally (*action*).
- 4.10.5 Additional monitoring of the status of the SOOPIP fleet is provided by JCOMMOPS (<u>Annex VII</u>). In particular, JCOMMOPS routinely collects metadata about the XBT profiles completed, and provides an estimates of how the actual SOOP sampling compares to the scientific requirements. The SOT urges the SOOP operators to regularly provide the SOT Technical Coordinator at JCOMMOPS as soon as possible with the required SOOP metadata permitting the compilation of the SOOP survey (*action*).

#### 4.11 Other sources of data

#### Surface underway ocean data

- 4.11.1 The Global Ocean Surface Underway Data Pilot Project (GOSUD<sup>71</sup>) is an Intergovernmental Oceanographic Commission (IOC) programme designed as an end-to-end system for surface ocean data collected by ships at sea. The goal of the GOSUD Project is to develop and implement a system for acquisition and management of these data. Currently, the parameters involved are sea surface salinity and sea surface temperature.
- 4.11.2 Recently, major work has been performed on tools and methods to enable the generation of delayed mode datasets of a higher quality, and to visualize existing, near real time datasets. The GOSUD project is seeking scientists or data managers that could help with data assessment.
- 4.11.3 As highlighted in the Global Climate Observing System (GCOS) Implementation Plan (GCOS-138), there is an need for surface data and sea surface salinity data. GOSUD has proven the feasibility of data collection, quality control maintaining a global archive of Sea Surface Salinity (SSS). The robustness of the project is effective, and most of the partners have been involved in the Project since it began in 2001. The number of partners involved in the project must however increase (*action*). The objective for 2012-2013 is to recruit research vessels that could transmit SSS data in either near real time or after the ship reaches port. This could be either non quality controlled data or processed in delayed mode data. The GOSUD project requires that IODE national representatives support the project by providing SSS data, either by opening their

<sup>69</sup> http://odp.oceandataportal.net/odp/

<sup>70</sup> http://coastwatch.pfeg.noaa.gov/erddap/tabledap/erdGtsppBest.html

<sup>71</sup> http://www.gosud.org

archives or by providing recent data. The first priority will be directed at research vessels or merchant ships that operate on regular lines.

- 4.11.4 The SOT recommends that its members support the project by distributing information on GOSUD within their country. Potential contributors can participate by either providing data to the project or by providing scientific or data management expertise that could enhance the quality of the GOSUD dataset and /or enlarge the network.
- 4.11.5 The SOT recommends distributing the software that has been developed by IRD France- to produce the delayed mode dataset (*action*).

#### 5. SUPPORTING ACTIVITIES

## 5.1 Port Meteorological Officers

5.1.1 In recruiting voluntary observing ships and assisting them in their meteorological work, direct contact with ships' officers is often needed to provide them with instructive material and other documents, to inspect meteorological instruments on board ships, to collect completed hardcopy logbooks and to download log files from electronic logbooks, and to provide feedback on the quality of their observations. For this purpose, Port Meteorological Officers (PMOs), ideally with seagoing experience, should be appointed at the main ports routinely visited by observing ships. The role of the PMO is described in WMO 471, Chapter 6.

#### 5.2 Coordination issues

- 5.2.1 Within the above context, the SOT programmes and associated programmes are best placed to identify the precise needs in their particular areas of responsibility and to obtain the resources required.
- 5.2.3 There are other areas where the Team is best placed to advise on overall methodology and policy; including:
  - Providing information and guidance on higher level requirements of international programmes of interest to WMO and IOC applications;
  - Addressing cross-cutting issues and synergies in the view to propose common solutions.
- 5.2.3 The SOT is also served by a part-time Technical Coordinator (TC, see <u>Annex VIII</u>) based at the JCOMM *in situ* Observations Programme Support centre (JCOMMOPS) who provides a valuable coordination and support service to the component programs of the SOT. The role of the TC is to provide ongoing support to meet the operational requirements of the component panels of the SOT, such as: liaison and international focus, problem resolution, information exchange, quality monitoring, network monitoring and network review. More specifically the SOT Technical Coordinator (TC):
  - Maintains liaison with current VOS, SOOP and ASAP Operators:
  - Provides a focus for contact by other international programmes and new programme operators;
  - Provides problem resolution, in particular for problems related to GTS traffic;
  - Facilitates information exchange, in particular through the JCOMMOPS website;
  - Maintains quality control systems, in particular the VOS QCRelay;
  - Provides network monitoring, in particular the XBT SOOP;
  - Provides network review, in particular the XBT SOOP; and
  - Maintains the MASK<sup>56</sup> vs. REAL<sup>57</sup> callsign lookup table to support callsign masking.

- 5.2.4 In practical terms, the SOT Technical Co-ordinator works alongside the co-ordinators of other observing systems to implement a common approach to deployment strategy, data management and quality control, and to ensure the most efficient use of deployment opportunities. In this regard, the SOT actively encourages the operators of other observing and satellite data collection systems to make full use of the SOT's experience and expertise in these areas (*action*).
- 5.2.5 Longer-term future requirements for JCOMMOPS in support of the SOT also include distribution of XBT probes from the JCOMM XBT Probe Pool.
- 5.2.6 The SOT strongly recommends that Members/Member States contribute to the funding of the SOT Technical Coordinator's position, and to JCOMMOPS, in order to ensure enhancement and sustainability of those functions (*action*).

#### 5.3 Recruitment strategies

- 5.3.1 The recruitment of ships poses a huge logistical problem, and often depends of factors outside of the scope of the WMO and IOC communities (e.g. ships changing routes, ships changing owners, acts of piracy, commercial or security concerns of the shipping companies).
- 5.3.2 While a uniform coverage of the oceans is desirable, this is difficult to achieve in view of the large differences in the density of shipping traffic. This traffic is comparatively dense in the northern hemisphere, but this is not the case in the tropics or in the southern hemisphere. Consequently, greater attention should be given to the recruitment of voluntary observing ships in these areas (*action*).
- 5.3.3 The recruitment of ships is showing increasing signs of strain, and the SOT will actively pursue additional strategies, recognizing that the issue of funding and associated logistical effort will have to be tackled (*action*).
- 5.3.4 Criteria for recruitment of vessels are details in WMO No. 471, Chapter 6.

#### 5.4 Capacity-Building and user workshops

- 5.4.1 In recognition of the vast experience that exists amongst its members, the desire for developing nations to become engaged in ship-based observation activities, and the benefits that would accrue to the SOT from developing collaborative arrangements with these countries, the SOT will actively create and deliver training workshops targeted at these regions (*action*). A good example of such workshops are the international workshops for PMOs.
- 5.4.2 Materials developed for these workshops will be added to the repositories of educational resources on websites such as Ocean Teacher (<a href="http://ioc.unesco.org/oceanteacher">http://ioc.unesco.org/oceanteacher</a>) (<a href="http://ioc.unesco.org/oceanteacher">action</a>).
- 5.4.3 The SOT recognizes the enormous importance of engaging with the many communities that impinge upon its activities, from the research organizations developing new sensors to the manufacturers that provide the products on which the ship operators depend and the user groups, both operational and research that depend on ship-based observations. To this end, it will, from time to time, organize scientific and technical workshops to draws together these communities in addressing key common issues (*action*). Typically such workshops are organized in conjunction with regular SOT Sessions.
- 5.4.4 The SOT has established the DBCP/SOT drifter donation programme (VOS-DP) to assist developing countries in setting up embryonic national VOS Scheme programmes, whereby the donated drifter would be installed onboard a newly recruited ship as an autonomous AWS to provide a low cost, quality observation solution. WMO Members or IOC Member States interested in joining the VOS Scheme are eligible to receive a drifter donated by the Global Drifter

Programme (GDP) under certain conditions. The scheme and conditions to participate is details in *Annex VI*.

#### 5.5 Task Teams and Pilot Projects

5.5.1 Experience has shown that specific technical or organizational issues facing the SOT are often best attacked by a small team of experts, working during intersessional periods, and that their deliberations may lead logically to coordinated evaluation activities. The SOT will continue to foster the creation of such Task Teams and Pilot Projects as an efficient way of meeting its objectives within resource constraints (*action*). The current SOT Task Teams are listed in *Annex II*.

## 5.6 Assistance to other programmes

5.6.1 The voluntary fleets under the VOS, SOOP, and ASAP are the primary vehicle for the deployment of drifting buoys, Argo profiling floats, and in some case (Research Vessels) for the servicing of moored buoys in the high seas. The SOT will continue the cooperation with these other programmes to assist them with their activities using ship resources (*action*).

#### 5.7 Other outreach activities

5.7.1 The SOT is increasingly cited as a model of a practical coordination group, capable of managing the transition of an observing system from the research laboratory to the operational arena. Other bodies frequently come to the SOT for advice and assistance, and the SOT will continue to offer every possible support to such groups, in recognition that its activities are but a component of a much wider effort (*action*).

#### 6. RESOURCE REQUIREMENTS

#### 6.1 Human resources

6.1.1 The SOT is relying partly on the services provided by the SOT Technical Coordinator (as well as by the support afforded to him by the buoy operators and other agencies) for implementing its objectives. The SOT will continue to actively seek adequate and secure resources to ensure the continued employment of its Technical Co-ordinator (*action*). In this context, the SOT, in collaboration with other Panels and Groups supporting the JCOMMOPS, will make every effort to act as a responsible employer and will make every effort to ensure that sufficient and stable funding is in place to meet its obligations in this regard.

#### 6.2 Hardware and procurement

- 6.2.1 JCOMM-II decided to establish a common fund for ship consumables; to provide a mechanism to Member States to increase resources committed to supplying expendables for ship observations in support of international implementation plans. The purpose was initially to focus on XBTs, but other consumables could be added over time. An official letter from the Chairperson of the SOT to the WMO should authorize proposed expenditures if sufficient commitments are made to the Trust Fund.
- 6.2.3 Enquires made nationally by some Members/Member States to provide funds to this common fund have been unsuccessful, mainly because of the lack of mechanisms available to accomplish this type of operation. Meanwhile, NOAA continues to provide funds to purchase XBT probes at a reduced price and provide them to international partners (France, Australia, Brazil, and South Africa). The number of probes donated by NOAA is currently about 2000 per year, and is likely to increase in the future. These probes account for approximately 15% of probes deployed globally, and 100% of the probes deployed by France, Brazil, and South Africa. These steps will

continue as no contributions are made to this Trust Fund. SOOPIP still has to formulate a workplan for the XBTs to be purchased by the Trust Fund, should donations be received.

6.2.4 Members/Member States are urged to consider contributing to the Trust Fund for consumables (*action*).

# 7. THE SOT ROLE WITHIN JCOMM, AND THE UMBRELLA ORGANIZATION, WMO AND IOC

- 7.1 Since its establishment by JCOMM-I in 2011, the SOT has been successful in resolving many operational and co-ordination issues regarding ship data quality, data flow, deployment scheduling and so on. Synergies and cross cutting issues between the three sub-Panels, and with the associated programmes have been explored, and many recommendations made by SOT sessions on the way forward in the view to build on those synergies, share resources, and develop a more integrated, more efficient, and cost-effective observing system using ship fleets.
- 7.2 The SOT implementation strategy is consistent with the JCOMM Observing System Implementation Goals for Building a Sustained Global Ocean Observing System in Support of the Global Earth Observation System of Systems (GEOSS)<sup>6</sup>.
- 7.3 As part of its contribution to the WMO Strategic Plan for 2012 to 2015, and particularly to Expected Result 4<sup>72</sup>, the SOT is committed to assisting in the development of the WMO Integrated Global Observing Systems (WIGOS), facilitating ship data exchange through the WMO Information System (WIS). From that perspective, the SOT is committed to follow the legacy recommendations from the Pilot Project for the integration of marine and other appropriate observations into the GOS (or WIGOS Pilot Project for JCOMM) as described in Section 2.3 above.
- 7.4 The SOT is also committed to responding to the observational data requirements of the developing Global Framework for Climate Services (GFCS). From that perspective, the SOT will be working at the sustainability of the ship fleets already contributing to the GCOS Implementation Plan, and its 2010 update.
- 7.5 In addition, the SOT agrees that operational and research observing networks in Polar Regions should be integrated within the framework of the WMO Integrated Observing System (WIGOS) and the WMO Information System (WIS), be enhanced to include cryosphere related variables recognizing that a major contribution to this objective will be through development of the Global Cryosphere Watch (GCW). While ship routes are now becoming open from time to time because of global warming, the SOT is committed to contribute to the Implementation phase of the GCW (2012-2019) by recruiting ships sailing in the polar regions (*action*).

#### SOT contribution to JCOMM OPA priority activities for 2012-2016

- 7.6 The SOT at its seventh Session agreed with the following regarding the JCOMM Observations Programme Area (OPA) priority activities for this JCOMM intersessional period (2012-2016):
  - a) <u>Implementation of WIGOS</u>: The Team agreed again to respond to the Legacy Recommendations of the JCOMM Pilot Project for WIGOS as agreed at the previous SOT Session (see paragraph 10.2 of SOT-6 Final Report);
  - b) <u>Requirements setting, and priorities</u>: The Team recalled that it is committed to respond to the goals sated in the JCOMM Observations Programme Area (OPA) Implementation Goals (OPA-IG), as stated in the draft SOT Implementation Strategy

<sup>72</sup> ER-4: Enhanced capabilities of Members to access, develop, implement and use integrated and interoperable Earth- and spacebased observation systems for weather, climate and hydrological observations, as well as related environmental and space weather observations, based on world standards set by WMO.

(see item 10). The Team is also contributing to the WMO Rolling Review of Requirements, and responding to the Implementation Plan for the Evolution of Global Observing Systems (EGOS-IP<sup>73</sup>);

- c) Global observing effort with more contributors: The Team is encouraging more partners to joint its activities, and contribute to the SOT implementation effort; the SOT Capacity Building activities (PMO workshops, "Buddy" and VOS donation programmes) are also meant to bring new partners from developing countries in the area of ship observations.
- d) New ocean observing platform types: The Team is looking at using new technologies (e.g. AWS systems onboard ships; autolaunchers; TSG, pCO<sub>2</sub>), and is collaborating with other groups for the deployment of existing and new types of instruments from ship (e.g. drifters, Argo floats, surface wave gliders, etc.). The cooperation with the World Ocean Council will also bring new opportunities for the recruitment of new vessels to participate in the activities of the SOT.
- e) <u>Synergies</u>: The Team is a strong supporter of the JCOMMOPS, including through financial contributions. JCOMMOPS is a key resource for developing synergies between observing systems to exploit the potential of joint deployment opportunities, and to foster a common approach to sensor development and best practices. The SOT Tasks Teams, and Pilot Projects also play a key role in this regard.
- f) Pilot Projects: The Team is supporting establishment of pilot projects which are meant to explore new ocean sensor, ocean observing platform, and data telecommunication technologies, promote the most cost-effective use of the existing resources, and optimal use of potential synergies between various observing systems (e.g. in situ // satellite integration with the HRSST Pilot Project). The Team is encouraging a more pro-active approach of its members for promoting such pilots. The Team also noted the Resolution from the third DBCP Capacity Building workshop for countries of the Western Indian Ocean region (Mombasa, Kenya, 16-20 April 2012) to establish an SOT Pilot Project to act as co-operative venture among countries within the Indian Ocean to enhance the provision of marine meteorological and oceanographic data in support of a diversity of national, regional and global programmes. The Team designated Kenya to lead this Pilot Project, set up a Steering Team tasked to develop a workplan for the Pilot Project, and to report at the next SOT Session on the outcome. The draft white paper and embryo workplan is provided in Annex XVI of SOT-8 final report.
- g) <u>Capacity building</u>: The Team is committed to develop partnerships between developed countries and developing countries, and organize PANGEA<sup>74</sup> type capacity building activities, including training workshops (e.g. international PMO workshops) on implementation of ship-based observation programmes, and data use.
- h) <u>Standards and best practices</u>: The Team is committed through its Task Team on Instrument Standards (see item 6.5) to review the requirements for documenting standards and best practices regarding the making of ship-based observations, including the review of the Technical Regulations as documented in the relevant WMO and IOC Publications. The Team also invited its members to make use of the Regional Marine Instrumentation Centre (RMIC<sup>75</sup>) facilities in their respective regions to ensure traceability of marine meteorologic and oceanographic observations.

<sup>73</sup> http://www.wmo.int/pages/prog/www/OSY/Publications/EGOS-IP-2025/EGOS-IP-2025-en.pdf

<sup>74</sup> Partnership for new GEOSS Applications - http://www.jcomm.info/pangea-concept

<sup>75</sup> There are currently two RMICs in Mississippi, USA for RA-IV, and in Tianjin, China for RA-II and the Asia Pacific region. Plans are underway to establish an RMIC for RA-I in Casablanca, Morocco.

i) <u>Data & metadata exchange</u>: The Team is committed to collect and share instrument/platform metadata concerning observations made from ships (see items 6.4 and 9.3).

## SOT contribution to JCOMM DMPA priority activities for 2012-2016

- 7.7 The SOT at its seventh Session agreed with the following regarding the JCOMM Data Management Programme Area (DMPA) priority activities for this JCOMM intersessional period (2012-2016):
  - a) Ocean Data Standards: The Team (i) invited its members to review ocean data standards submitted through the JCOMM-IODE Ocean Data Standards Process (ODS<sup>76</sup>).
  - b) <u>IODE Ocean Data Portal</u>: The Team invited its members holding ship observation data sets to provide the corresponding discovery metadata in the appropriate search standard ISO 23950, and discovery metadata standard ISO 19115, and make them available through the WMO Information System (WIS) or the IODE Ocean Data Portal (ODP).
  - c) Marine Climate Data System (MCDS): The Team invited its members to follow the development of the MCDS closely (see for example the final report of the 4<sup>th</sup> Session of the ETMC), and make sure that delayed mode and historical ship data will comply with the requirements of the MCDS. Team members, may also consider collaborating with the ETMC through participation in its Task Team on the MCDS so that the SOT requirements are also considered in these developments.
  - d) Instrument/Platform metadata: See item (i) under paragraph 7.6 above.
  - e) <u>Marine Climatology workshops (CLIMAR <sup>77</sup>, MARCDAT <sup>78</sup>)</u>: The Team invited its members to consider participating at the CLIMAR and MARCDAT workshop once planned.

77 CLIMAR: JCOMM Workshop on Advances in Marine Climatology; next workshop is tentatively planned in 2014

<sup>76</sup> http://www.oceandatastandards.org/

<sup>78</sup> MARCDAT: International workshop on Advances in the Use of Historical Marine Climate Data; next workshop is tentatively planned in 2016

#### ANNEX I

# TERMS OF REFERENCE OF THE JCOMM SHIP OBSERVATIONS TEAM

(Excerpt from the Annex to Resolution 3 (JCOMM-4), Terms of Reference and General Membership of the Coordination Group and Teams of the Observations Programme Area)

## (1) Observations Coordination Group

. . .

## (2) Ship Observations Team

#### **Terms of Reference**

The Ship Observations Team shall:

- (a) Respond to requirements for ship-based observational data expressed by relevant existing international programmes and/or systems in support of marine services, and coordinate actions to implement and maintain the networks to satisfy these requirements;
- (b) Provide continuing assessment of the extent to which those requirements are being met;
- (c) Develop methodology for constantly controlling and improving the quality of data;
- (d) Review marine telecommunication facilities and procedures for observational data collection, as well as technology and techniques for data processing and transmission, and propose actions as necessary for improvements and enhanced application;
- (e) Coordinate Port Meteorological Officer (PMO)/ship greeting operations globally, propose actions to enhance PMO standards and operations, and contribute as required to PMO and observers training;
- (f) Review, maintain and update as necessary technical guidance material relating to ship observations and Port Meteorological Officers;
- (g) Liaise and coordinate as necessary with other JCOMM programme areas and expert teams, as well as with other interested parties;
- (h) Participate in the planning activities of the appropriate observing system experiments and major international research programmes as the specialist group on observations based onboard ships, including Voluntary Observing Ships, Ships-Of-Opportunity and research ships;
- (i) Seek new opportunities for deploying various kinds of measuring devices as recommended by the relevant panels and widely publicise those opportunities;
- (j) Develop as necessary new pilot projects and/or operational activities and establish new specialized panels as required;
- (k) Carry out other activities as agreed by participating Members/Member States to implement and operate the SOT programme and to promote and expand it internationally.

#### **Terms of Reference of Component Panels**

## Ship-of-Opportunity Implementation Panel (SOOPIP)

The Ship-of-Opportunity Implementation Panel (SOOPIP) coordinates the installation and deployment of instrumentation from Ships of Opportunity that travel in fixed transects, and in particular coordinates the implementation of regional and basin-wide instrumentation that measure physical, chemical and biological parameters, such as XBTs, TSGs, and CPR. Its terms of reference are to:

- (a) Review, recommend on and, as necessary, coordinate the implementation of specialized shipboard instrumentation and observing practices dedicated, but not limited, to temperature and salinity measurements;
- (b) Coordinate the exchange of technical information on relevant oceanographic equipment and expendables, development, functionality, reliability and accuracy, and survey new developments in instrumentation technology and recommended practices;
- (c) Ensure the distribution of available programme resources to ships to meet the recommended sampling network in the most efficient way;
- (d) Ensure the transmission of data in real time from participating ships; ensure that delayed mode data are distributed in a timely manner (within 24 hours of the observations) to data processing centres;
- (e) Maintain, through the SOT chairperson, appropriate inventories, monitoring reports and analyses, performance indicators and information exchange facilities;
- (f) Provide guidance to the coordinator in supporting the Ship-of-Opportunity Programme (SOOP);
- (g) Prepare annually a report on the status of SOOP operations, data availability and data quality;
- (h) Where relevant, serve as a platform for other observational programmes;
- (i) Maintain close communications with the scientific community;
- (j) Support the formation of an XBT Science Team dedicated to meet and discuss on a periodic basis results and ongoing research performed with XBT observations.

#### **Voluntary Observing Ship Panel**

The Voluntary Observing Ship (VOS) Panel shall:

- (a) Review, recommend and coordinate the implementation of new and improved specialized shipboard meteorological instrumentation, siting and observing practices, as well as of associated software;
- (b) Support the development and maintenance of new pilot projects;
- (c) Oversee the upgrade of ships to VOSClim standard, and encourage other new ships to be recruited to the VOSClim class;
- (d) Develop and implement activities to enhance ship recruitment, including promotional brochures and training videos;

(e) Prepare annually a report on the status of VOS operations, data availability and data quality.

## **General Membership**

- Chairperson of the Ship Observations Team, selected by the Commission
- Chairpersons of the SOOPIP and Voluntary Observing Ship Panel, selected by the Commission
- Open membership, comprising operators of VOS and SOOP, representatives of monitoring centres, data management centres and bodies, representatives of the International Mobile Satellite Organization and other communications satellite systems, representatives of manufacturers, representatives of science advisory bodies and users as appropriate.

The JCOMM In Situ Observing Platform Support Centre will participate in the work and the meetings of the Ship Observations Team.

\_\_\_\_\_

# **ANNEX II**

# **SOT TASK TEAMS**

Name	Chair	Terms of Reference and membership
Task Team on ASAP	Mr Rudolf KROCKAUER E-ASAP Programme Manager Deutscher Wetterdienst Bernhard-Nocht-Strasse 76 20359 Hamburg Germany Tel: +49 40 6690 1580 Fax: +49 40 6690 1496 Email: Rudolf.Krockauer@dwd.de	See website  (See also the ASAP National Focal Points the web)
Task Team on Instrument Standards	Mr Henry KLETA Senior Field Service Engineer Deutscher Wetterdienst Frahmredder 95 22393 Hamburg Germany Tel: +49 (40) 6690-2160 Fax: +49 (40) 6690-2099 Email: Henry.Kleta@dwd.de	See website
Task Team on Metadata for WMO No. 47	Mr Graeme BALL Manager, Marine Operations Group Australian Bureau of Meteorology 700 Collins Street Docklands GPO Box 1289 Melbourne VIC 3001 Australia Tel: +61-3 9669 4203 Fax: +61-3 9669 4168 Email: g.ball@bom.gov.au	See website
Task Team on Satellite Communications Systems	Mr Pierre BLOUCH E-SURFMAR Programme Manager Météo France, Paris Centre de météorologie marine 13 rue du Chatellier CS 12804 F-29228 Brest cedex 2 France Tel: +33 (0) 2 98 22 18 52 Fax: +33 (0) 2 98 22 18 49	See website
Task Team on VOS Recruitment and Programme Promotion	Email: pierre.blouch@meteo.fr Ms Sarah North Marine Networks Manager Met Office FitzRoy Road Exeter Devon	See website

EX1 3PB

United Kingdom

Tel: +44 (0) 1392 885 617 Fax: +44 (0) 1392 885 681

Email: sarah.north@metoffice.gov.uk

Task Team on Callsign Masking and encoding SOT Advisory Group on Coding Mr Graeme BALL (see details above) Mr Graeme BALL (see details above) See website

See website

#### ANNEX III

#### **OVERARCHING SOT IMPLEMENTATION PLAN**

#### 1. Structure

- 1.1. The Ship Observations Team (SOT) consists of a group of enduring and successful data collection programmes, comprising:
  - 1.1.1. The Voluntary Observing Ships (VOS) scheme,
  - 1.1.2. The Ship-of-Opportunity Programme (SOOP),
  - 1.1.3. The Automated Shipboard Aerological Programme (ASAP).

## 2. Objectives

- 2.1. To manage, coordinate and, wherever possible, integrate these programmes to support a range of well defined operational and research applications.
- 2.2. To liaise and coordinate with other groups that use volunteer ships as environmental observing platforms, with a view to their participation in SOT.
- 2.3. To foster greater national coordination between agencies involved in similar or related marine observing programmes.

#### 3. Working Arrangements

- 3.1. SOT meets approximately every 2 years and incorporates separate, but plenary sessions of:
  - 3.1.1. the Voluntary Observing Ship Panel (VOSP), including the VOS Climate Project (VOSClim), and
  - 3.1.2. the Ship-of-Opportunity Implementation Panel (SOOPIP).
- 3.2. Issues and reports that are of interest to all programmes are addressed during the Common Session of SOT.
- 3.3. The Common Session of SOT is presided over by the chairperson of SOT.
- 3.4. Issues and reports that are relevant to a particular programme or special project are addressed during the Panel Session appropriate to that programme or project.
- 3.5. The Panel Sessions are presided over by the chairpersons of VOSP and SOOPIP as appropriate.
- 3.6. Much of the work of SOT is achieved during the inter-sessional period by Task Teams established to examine and make recommendations about specific issues. Task Teams work predominantly by email and report at SOT.
- 3.7. Scientific advice and guidance to SOT is provided by panels and bodies for climate and operational meteorology, including;
  - 3.7.1. GCOS/GOOS/WCRP Ocean Observations Panel for Climatology (OOPC),
  - 3.7.2. CLIVAR Global Synthesis and Observations Panel (GSOP)
  - 3.7.3. WMO Commission for Basic Systems (CBS).

## 4. Status

- 4.1. The three programme panels of SOT continue to explore opportunities to integrate their sampling programmes. An example of this, although still in its infancy, is the work by the *Task Team on VOS Recruitment and Programme Promotion* to develop design guidelines for ship builders that will provide the infrastructure on new ships to meet a variety of current and future sampling requirements.
- 4.2. Greater cooperation and coordination between the programmes is providing increased opportunities to deploy drifting buoys and profiling floats. National VOS, SOOP and ASAP operators are encouraged to provide JCOMMOPS (JCOMM in-situ Observing Platform Support Centre) with details about potential deployment opportunities that may be provided by their ships.
- 4.3. The traditional role of the PMO in servicing only VOS vessels is changing as a result of programme integration. This is particularly evident in countries where the PMOs also provide a ship-greeting service to oceanographic observation ships.
- 4.4. PMOs also support regional buoy and float deployment programmes in addition to their own national programmes. This directly supports the objectives of the Data Buoy Cooperation Panel (DBCP) and its Regional Action Groups, and also the Argo Science Team (AST).
- 4.5. Cooperation and coordination between the programmes, as well as with other groups that use volunteer ships as observing platforms, is helping to ensure that the better reporting and more obliging vessels are not being over-tasked.
- 4.6. A benefit of improved national coordination, although this might be a long-term strategy in some participating countries, combined with the greater use of PMOs to recruit sampling vessels, is the reduction in the number of visitors to ships with sampling programme requests.
- 4.7. Cooperation with other groups that use ships as observing platforms is raising the awareness of:
  - 4.7.1. The need for comprehensive observer/operator training and re-training.
  - 4.7.2. Data standards.
  - 4.7.3. Equipment standards.
  - 4.7.4. Equipment calibration.
  - 4.7.5. Data processing methods, including quality control and quality monitoring,
  - 4.7.6. Data reporting methods.
- 4.8. SOT, through the Secretariat, liaises with the relevant international bodies such as the International Ocean Carbon Coordination Project (IOCCP), and Seakeepers International.
- 4.9. JCOMMOPS provides monitoring and on-going programme support to SOOPIP (and DBCP), and is becoming increasingly active in supporting the VOS Scheme.

## **ANNEX IV**

## **SOT KEY PERFORMANCE INDICATORS (KPIS)**

TABLE 1: KPIs FOR THE VOS AND VOSCLIM

KPI	Definition	Туре	Target
1	Percentage of VOSClim ships in the global active VOS <sup>1</sup>	Quantity	> 25%
2	Percentage of VOS ships to meet the reporting criteria of an 'Active ship' by providing an average of 20 Observations per month	Quantity	100%
3	Percentage of VOSClim class ships per month being flagged on the Suspect List for Air Pressure	Quality	< 3%
4	Percentage of VOSClim class observations to be received within 120 minutes	Timeliness	> 95%

## **TABLE 2: KPIs FOR THE SOOPIP**

KPI	Definition	Туре	Target
5	Number Frequently Repeated (FR) mode lines carried out	Quantity	25
6	Number of High Density (HD) mode lines carried out	Quantity	24
7	Number of Low Density (LD) mode lines carried out	Quantity	0
8	If all lines are carried out, number of XBTs that should be deployed each year	Quantity	33,000

<sup>1</sup> The global active VOS is defined as the number of VOS registered in the Pub47 and reporting at least once per month – Today there are about 2000 such ships.

## **ANNEX V**

## **XBT LINE RESPONSIBLITIES**

## **XBT TRANSECT IMPLEMENTATION RESPONSIBILITIES**

The table below provides information on the institutions taking the lead in one or more aspects of the implementation of the XBT transects as agreed at SOT-VI (2011).

Transect	Agency	Status	Year	Agency key
AX01	5, 1, 23	Active		
AX02	1, 23	Active		1 USA-AOML
AX03	10	Active		
AX04		Active		2 USA-SIO
AX07	1	Active	1995	
AX08	1, 6	Active	2000	3 USA-NMFS
AX10	1	Active	1997	
AX11	10	Active		4 AUS-CSIRO
AX15	5	Active		
AX18	1, 11, 6	Active	2002	5 FRA-IRD/BREST
AX19	1	Active		
AX20	5, 1, 23	Active		6 ZAF-UCT
AX22	2, 1, 11	Active	1996	
AX25	1, 6, 20	Active	2004	7 FRA-IRD/NOUMEA
AX29	1			1
AX32	1, 3	Active	1981	8 JPN-TOHOKU-U
AX34	, -			
AX97	1, 13	Active	2004	9 AUS-BOM
PX02	9	Active		7
PX04	7	7 10 11 10		10 GER-BSH
PX05	2, 16, 17, 7	Active	2009	_
PX06	2, 7, 1	Active	1986	11 ARG-SHN
PX08	2, 1	Active	2004	
PX09	2, 1	Active	1987	12 IND-NIO
PX10	2, 1	Active	1991	† <u></u>
PX11	9	Active	1001	13 BRA-FURG
PX12	7	Active		
PX13	2, 7, 1	Active	1986	14 UK-UKMO
PX18	1	7101170	1000	† <u>_</u>
PX21	<u>'</u>			15 IND
PX26	1			40 1001 1044
PX30	4, 2, 7	Active	1991	16 JPN-JMA
PX31	2, 7, 1	Active	1986	47 1011 14140750
PX32	4	Active	1000	17 JPN-JAMSTEC
PX33	4	Active		40 NIZI MONIZ
PX34	4, 2	Active	1991	18 NZL-MSNZ
PX36	⊤, <b>∠</b>	7100140	1001	40 IDN
PX37	2, 1	Active	1991	19 JPN
PX38	2, 1	Active	1993	00 1114 DAG
PX39	25	Active	1990	20 UK-BAS
PX40	8, 17	Active	1998	
PX44	2, 1	Active	1990	21 IT-ENEA
PX45		Active	1881	00 IT INOCO
	8, 16 16	Active		22 IT-INOGS
PX46			1002	00 EDA UD:
PX50	18, 2	A otivo	1993	23 FRA-UParis
PX53	9	Active		

SOT Implementation Strategy – Version 1.0, March 2014

PX81	2		1997	
IX01	9, 1	Active		24 CY-U.Cyprus
IX02		Active		
IX06	6			25 CAN-DFO
IX08	12		1992	
IX09	14, 17			
IX10	14, 16, 17			
IX12	9	Active		
IX14	12	Active	1990	
IX15	2, 4, 6	Active	1994	
IX21	2, 4, 6	Active	1994	
IX22	9	Active		
IX28	4, 2	Active	1993	
IX29		Active		
IX31	2			
MX01	21, 9	Active		
MX02	21, 9	Active		
MX04	21, 9	Active		
MX05	21, 22	Active		
MX07	21, 24	Active		

- 48 -

#### **ANNEX VI**

#### **VOS DONATION PROGRAMME**

# DBCP/SOT DRIFTER DONATION PROGRAMME IN SUPPORT OF THE VOS SCHEME FOR DEVELOPING COUNTRIES (VOS-DP)

The Fourth International Port Meteorological Officer Conference (PMO-IV), and support to Global Ocean Observations using Ship Logistics (8-10 December 2010, Orlando, Florida, USA) recommended to initiate a DBCP/SOT drifter donation programme (VOS-DP) to assist developing countries in setting up embryonic national VOS<sup>1</sup> programmes whereby the donated drifter would be installed onboard a newly recruited ship as an autonomous AWS to provide a low cost, quality observation solution. Some countries expressed interest in participating in this programme (see Annex A).

WMO Members or IOC Member States interested in joining the VOS Scheme are eligible to receive a drifter donated by the Global Drifter Programme (GDP) under the following conditions:

- The country is a developing country and has currently no VOS programme;
- The country must identify one or two suitable vessels as prime candidates for installing a "deck drifter" on-board;
- The country shall designate a National Contact Point (NCP) to JCOMMOPS (<u>support@jcommops.org</u>) responsible for managing and operating the embryo national VOS programme;
- The NCP shall request JCOMMOPS to propose a Port Meteorological Officer (PMO) who can assist with regards to the collection of ship metadata, and setting up the VOS programme;
- The ship metadata for WMO Publication No. 47<sup>2</sup> should be initially collected and provided to the designated PMO. In particular, the route(s) (see Annex C) of each ship, and the reason for selecting each ship shall be indicated;
- The designated PMO shall notify the Chair of the VOS-DP Programme Evaluation Committee (PEC) (see Annex D for Terms of Reference and membership) when the country is ready to receive the drifter.
- Following decision by the Chair of the PEC, the donor, a participant in the Global Drifter Programme (GDP), will provide the drifter free of charge to the country, and pay for shipping and the associated satellite data telecommunication costs.
- All other related costs shall be supported by the country receiving the drifter.
- All custom issues shall be cleared by the country receiving the drifter. If required (e.g. for custom clearance), JCOMMOPS will issue a letter to formalize the donation

Annex B provides for a template of milestones required to track progress when a developing country is participating in the VOS-DP.

Annex E provides a simple guide for VOS start-up countries participating in the VOS-DP.

\_

http://www.bom.gov.au/jcomm/vos/

<sup>2</sup> http://www.wmo.int/pages/prog/www/ois/pub47/pub47-home.htm

## ANNEX A OF ANNEX V

# COUNTRIES WHICH EXPRESSED INTEREST IN PARTICIPATING IN THE DBCP/SOT DRIFTER DONATION PROGRAMMME AT PMO-IV:

- Kenya
- Chile
- Bahamas
- Gambia
- Peru
- Guatemala
- Indonesia

## **POTENTIAL DRIFTER DONORS:**

- Meteorological Services, Canada
- NOAA Atlantic Oceanographic and Meteorological Laboratory (AOML), USA

## **CANDIDATES AND PMOS WILLING TO ASSIST:**

Developing country receiving drifter	Candidate National Contact Points (NCP)	Buddy PMO
Bahamas	Godfrey BURNSIDE -	Ms Paula RYCHTAR -
	Godfrey.burnside@gmail.com	Paula.Rychtar@noaa.gov  Mr Robert NIEMEYER - pmojax@noaa.gov
Indonesia	Ms Nelly FLORIDA RIAMA -	Mr. John WASSERMAN -
	nelly frm@yahoo.com	john.wasserman@noaa.gov
Guatemala	Julio Amilcar MUNOZ -	Mr Tim KENEFICK - pmochs@noaa.gov
	jrico39@hotmail.com	
Chile	LCdr Alejandro DE LA MAZA - adelamazad@dgtm.cl	Mr Tim KENEFICK - pmochs@noaa.gov
Gambia	George STAFFORD -	Mr David DELLINGER - pmomia@noaa.gov
	staffordmaria@yahoo.co.uk	Mr Brian HOLMES - pmolax@noaa.gov
Kenya	Mr David MWARUMA -	Mr David DELLINGER - pmomia@noaa.gov
	davidmwaruma@gmail.com	Mr Brian HOLMES - pmolax@noaa.gov
Peru	Ms Amanda Yolanda LAPA	Mr Chris FAKES - pmohou@noaa.gov
	POCOMUCHA -	
	alapa@senamhi.gob.pe	

\_\_\_\_

## ANNEX B OF ANNEX V

## **TEMPLATE OF MILESTONES REQUIRED TO TRACK PROGRESS**

No.	Step	Ву	Status
1	National Contact Point (NCP) notified to JCOMMOPS	NCP	
2	Requirements provided to NCP	JCOMMOPS	
3	Candidate ship(s) identified	NCP	
4	NCP provides information to JCOMMOPS and	NCP	
	requests assistance from a PMO		
5	Buddy PMO proposed by the VOS-DP Programme	PEC	
	Evaluation Committee (PEC)		
6	Ship metadata provided to the assisting PMO for	NCP	
	each ship, including route, and rationale for		
	recruitment		
7	Buddy PMO checks metadata and coordinates	Buddy PMO	
	necessary corrections with the national contact point		
8	Buddy PMO notifies the committee about readiness	Buddy PMO	
	of the candidate country		
9	Evaluation by the committee	PEC	
10	Decision by the committee	PEC	
11	Drifter purchased and shipped by donor to the	Donor	
	country		
12	Customs cleared by receiving country	NCP	
13	Drifter received and checked by NCP	NCP	
14	Discussions with recruited vessel for preparing drifter	NCP	
	installation		
15	Drifter installation onboard the ship	NCP	
16	Drifter turned on, and data checked	NCP	
17	NCP requests service Argos to distribute the data on	NCP & Donor	
	GTS in FM-13 SHIP format <sup>1</sup>		
18	Data monitored by JCOMMOPS	JCOMMOPS	
	NCP checks for receipt of buoy data at his local	NCP	
	forecast centre <sup>2</sup>		
19	GTS distribution stopped in case of systematic errors;	NCP & Donor	
	or bias correction in case this can be done		
20	NCP to provide feedback to the ship on the	NCP	
	usefulness of the buoy data <sup>3</sup>	NOD	
21	Recovery of the drifter in case of failure or batteries	NCP	
	dead	NOD	
22	Drifter shipped back to the donor for	NCP	
	evaluation/refurbishment		

**Note**: JCOMMOPS should be regularly informed on progress of each milestone so that it can effectively assist and promote the initiative.

<sup>1</sup> Including provision of calibration curves, ship's call sign, GTS bulletin headers, and height of the drifter on the deck of the ship; as of 2013, FM-94 BUFR format shall be used instead

<sup>2</sup> This is to ensure that the country receiving the drifter is able to receive and use the data for local applications

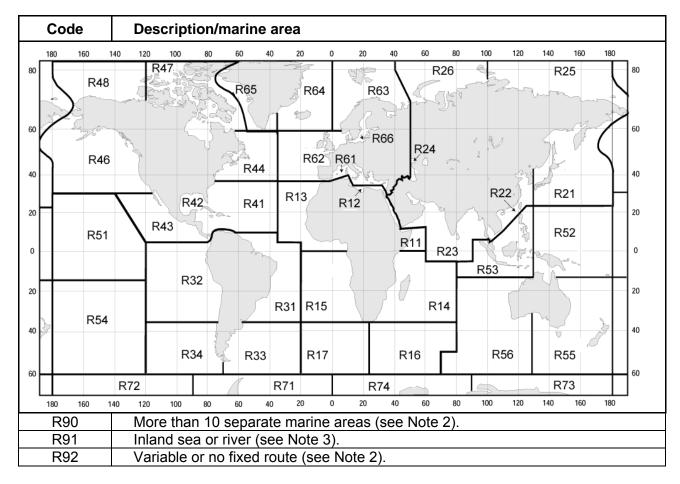
<sup>3</sup> This to build cooperation and trust with the ship

#### ANNEX C OF ANNEX V

#### VOS ROUTES1

1802

Rte Route



- Note 1 A maximum of 10 marine areas visited by the ship can be reported individually, otherwise use R90.
- **Note 2** For R90 or R92, specify the most visited marine area(s) by the ship in the footnote if this can be determined, e.g. "most visited R62, R41".
- **Note 3** For R91, specify the location in the footnote, e.g. "Black Sea", "Mackenzie River".
- Note 4 Use footnotes as necessary to provide more detail, e.g. "coastal service", "fixed location".
- Note 5 If using the semi-colon delimited metadata exchange format, include the relevant marine area in the footnote if more than one **rte** is defined, e.g. "R73 Austral Summer only", otherwise format the footnote as shown in the examples for Notes 2-4.

<sup>1</sup> From WMO Publication No. 47

#### ANNEX D OF ANNEX V

# TERMS OF REFERENCE AND MEMBERSHIP OF THE VOS-DP<sup>1</sup> PROGRAMME EVALUATION COMMITTEE (PEC)

The VOS-DP Programme Evaluation Committee (PEC) shall:

- 1. Collect all applications from developing countries willing to participate in the VOS-DP;
- 2. Evaluate the applications;
- 3. Communicate with the applicants and provide information about requirements as necessary;
- 4. Propose a Buddy Port Meteorological Officer (PMO) for assisting the applicant with regard to the collection of ship metadata, and setting up the VOS programme;
- 5. Decide whether applicants are eligible to receive one or more drifter(s);
- 6. Prepare and maintain a simple guide for VOS start-up countries which will cover the following:
  - Ship selection
  - Obtaining shipping company permission
  - Recording metadata
  - Buoy installation
  - Height offsets for barometer processing
  - GTS data distribution and QC monitoring.

#### In addition,

- 1. Applicants shall communicate with the PEC through JCOMMOPS;
- 2. JCOMMOPS shall record all relevant information collected from the applicants and make it available to the PEC through dedicated web pages; dedicated tracking tools shall also be developed;
- 3. The designated Buddy PMO shall notify the Chair of the PEC when the country is ready to receive the drifter.

#### Membership:

Name	Country/Agency	Email
Sarah North (action Chair,	United Kingdom, Metoffice	sarah.north@metoffice.gov.uk
PEC)		
Graeme Ball	Australia/BOM	G.Ball@bom.gov.au
Mathieu Belbéoch	JCOMMOPS	belbeoch@jcommops.org
Etienne Charpentier	WMO	echarpentier@wmo.int
Shaun Dolk	USA/NOAA	Shaun.Dolk@noaa.gov
Rick Lumpkin	USA/NOAA	Rick.Lumpkin@noaa.gov
Chris Marshall	Canada/MSC	Chris.Marshall@ec.gc.ca
Paula Rychtar	USA/NOAA	Paula.Rychtar@noaa.gov
John Wasserman	USA/NOAA	john.wasserman@noaa.gov

<sup>1</sup> DBCP/SOT drifter donation programme in support of the VOS Scheme for developing countries

#### ANNEX E OF ANNEX V

## GUIDE FOR VOS START-UP COUNTRIES PARTICIPATING IN THE VOS-DP1

## 1. Ship Selection

- a. Liaise with NMS Forecasting Centre to determine the preferred sea area for observations
- b. Use JCOMMOPS VOS maps <a href="ftp://ftp.jcommops.org/sot/VOS/Maps">ftp://ftp.jcommops.org/sot/VOS/Maps</a> to identify data sparse areas where observations are needed
- c. Use local port and shipping information to find ships which trade in the area of interest
- d. Prioritize suitable ships by considering length of time at sea (long sea time with short port stays is preferable to maximize useful observations), ease of visiting at a local port, the language spoken by ship's personnel, and any information about the shipping company.
- e. Select one or two ships to follow up

## 2. Obtaining Shipping Company Permission

- a. Contact shipping company or shipping agent to explain the VOS-DP programme
- b. Use the VOS advertising tools such as, the SOT PowerPoint presentation, the VOS brochure, the Maritime Safety Committee MSC Circ 1293, all available from the VOS website
  - http://www.bom.gov.au/jcomm/vos/information.html
- c. Explain that the only requirement from the ship is some space on a deck with a clear view of the sky, on which to install a buoy approximately 60 cm in diameter.
  - i. The buoy is a self-contained system, with its own power and satellite transmitter
- d. Explain that the atmospheric pressure data from the buoy will assist local forecasters in the preparation of marine forecasts and warnings
- e. Request permission to install a buoy on their ship
- f. Request permission to visit the ship to discuss the installation with the Master and crew and to select a suitable installation site

#### 3. Recording Metadata

- a. Visit the ship, taking care to comply with the security and safety regulations for the port and the ship
- b. Meet with the Master to discuss the installation and to select a suitable site
- c. With assistance from the Ship's Officers, and reference to the General Arrangement Plan and the list of 'Ships Particulars', record the ship's metadata in accordance with WMO Pub 47 requirements. For metadata instructions, refer to:

http://www.bom.gov.au/jcomm/vos/documents/pub47 documentation version3.pdf

- d. Send the metadata to designated Buddy PMO for checking
- e. Send the checked metadata to WMO <a href="mailto:pub47@wmo.int">pub47@wmo.int</a> after the buoy has been installed
  - i. Future metadata to be updated at least quarterly intervals following Pub 47 requirements

#### 4. Buoy Installation

- a. Record the Buoy Identification number this is currently a 5 digit number usually painted on the antenna or hull
- b. To keep the buoy batteries cool, the buoy should be painted white. Take care not to block the barometer breathing holes at the base of the antenna with paint
- c. The buoy should be installed in an upright manner, it could be lashed to a railing, or secured in a wooden box arrangement to prevent it rolling about.

<sup>1</sup> DBCP/SOT drifter donation programme in support of the VOS Scheme for developing countries

- d. Activate the buoy following the manufacturer's instructions, this is generally done by removing a magnet from the hull
- e. When installed, determine height of the buoy/barometer above the sea level. Measure this height from ship plans, or drop a string to the water to measure the distance. This method is suitable for a small ship where the draft does not change much. For larger ships apply an average draft to compute an average height above sea level. The buoy barometer height is metadata element brmH, recorded to 0.1 metres

## 5. Height offsets for Barometer Processing

- a. Advise Buddy PMO and Buoy Donor that buoy has been activated
- b. Advise Buoy number, Ship name, Ship callsign, Ship position, and buoy height above sea level to Buddy PMO and Buoy Donor
- c. Request Buoy Donor to put buoy on GTS in FM-13 SHIP format, with barometer height offset applied in the Technical File
- d. Request Buoy Donor to advise the name of the GTS Bulletin that the buoy data will be disseminated in.

#### 6. GTS data distribution and QC monitoring

- a. Advise local NMS to ensure arrangements are made to receive the GTS bulletin containing the buoy data.
- b. Use monitoring tools to check the pressure data from the buoy. Tools found at <a href="http://www.meteo.shom.fr/qctools/">http://www.meteo.shom.fr/qctools/</a>

In conjunction with the above information, refer to the VOS website <a href="http://www.bom.gov.au/jcomm/vos/">http://www.bom.gov.au/jcomm/vos/</a> and the Quick Reference Guide for PMOs <a href="http://www.bom.gov.au/jcomm/vos/quick">http://www.bom.gov.au/jcomm/vos/quick</a> reference pmo.html

February 2011

# **ANNEX VII**

# **STATUS MAPS**

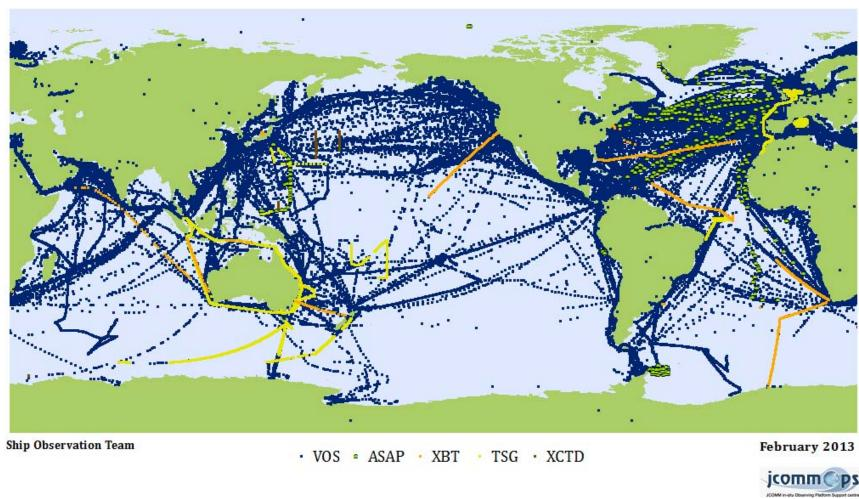


Figure 1: SOT reports in February 2013

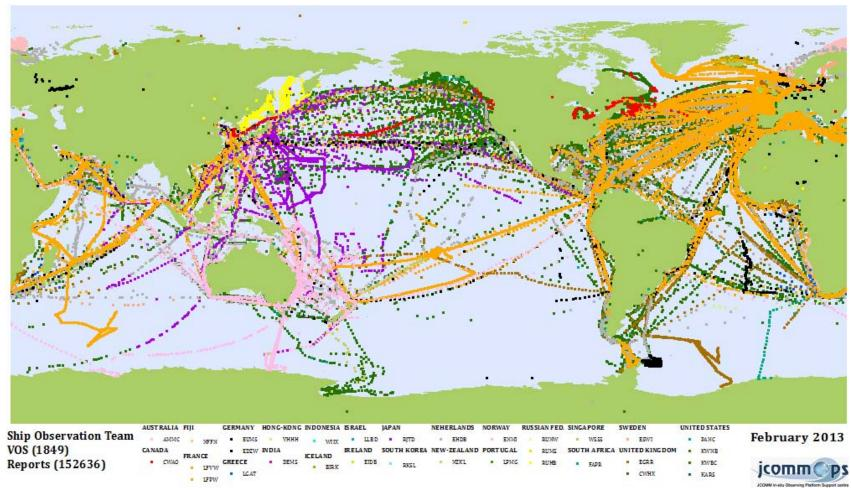
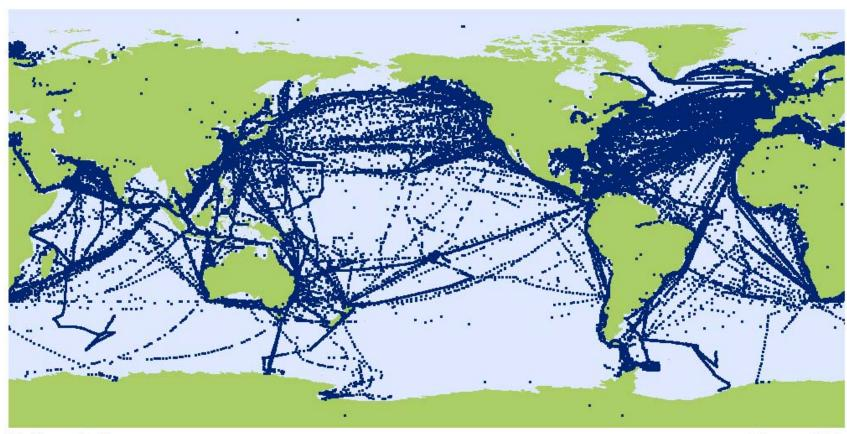


Figure 2: VOS reports distributed on GTS in February 2013

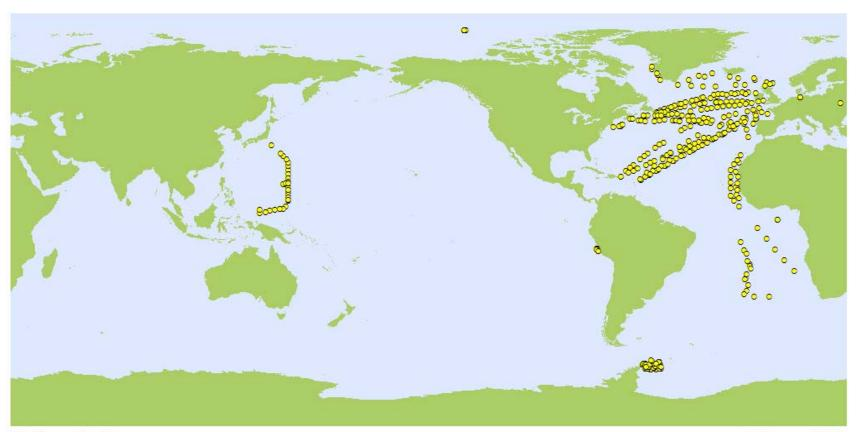


Ship Observation Team VOS (1849) Reports (152636)

Figure 3: VOS reports distributed on GTS in February 2013

February 2013





Ship Observation Team ASAP (21 ships)

February 2013



Figure 4: ASAP Aerological Profiles distributed on GTS in February 2013

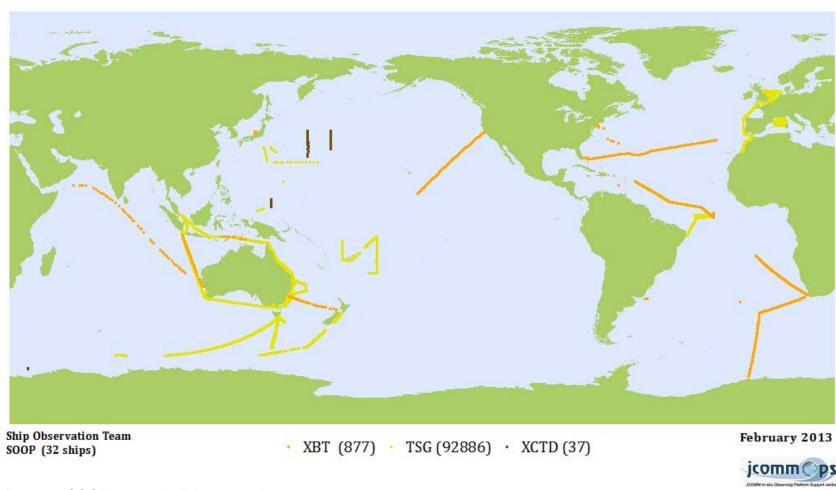


Figure 5: SOOP reports in February 2013

\_\_\_\_\_

#### **ANNEX VIII**

#### **CONTACT POINTS**

## Ship Observations Team (SOT)

## Chair, SOT

Mr Graeme BALL Manager, Marine Operations Group Australian Bureau of Meteorology 700 Collins Street

Docklands GPO Box 1289 Melbourne VIC 3001

Australia

Tel: +61-3 9669 4203 Fax: +61-3 9669 4168 Email: <u>q.ball@bom.qov.au</u>

View the list of **SOT National Focal Points** 

## Voluntary Observing Ship Scheme (VOS) Panel (VOSP)

#### Chair, VOSP

Ms Sarah North

Marine Networks Manager

Met Office

FitzRoy Road

Exeter

Devon EX1 3PB United Kingdom

Tel: +44 (0)1392 88 5617 Fax: +44 (0)870 900 5050

E-mail: sarah.north@metoffice.gov.uk

View the list of **VOSP** members

View the list of Port Meteorological Officers

#### Ship of Opportunity Implementation Panel (SOOPIP)

#### Chair, SOOPIP

Dr Gustavo J. GONI

Oceanographer

National Oceanic and Atmospheric Administration, Atlantic Oceanographic and

Meteorological Laboratories; OAR Physical Oceanography Division

USDC/NOAA/AOML/PHOD 4301 Rickenbacker Causeway

Miami FL 33149 United States

Tel: +1 305-361-4339 Fax: +1 305-361-4412

Email: <u>gustavo.goni@noaa.gov</u>

View the list of SOOPIP members

## Technical Coordinator of the Ship Observations Team (SOT)

Mr Martin Kramp

JCOMM in situ Observing Platform Support Centre, JCOMMOPS

8-10 rue Hermès

Parc Technologique du Canal 31520 Ramonville St Agne

France

Tel: +33 5 61 39 47 30 Fax: +33 5 61 75 10 14 Email: kramp@jcommops.org

#### **VOSClim Focal Point**

Mr John WASSERMAN

**VOS Operations Manager** 

NOAA National Data Buoy Center

**NDBC** 

Bldg 3203

Stennis Space Center MS 39529

**United States** 

Tel: +1 228-688-1818 Fax: +1 228-688-3923

Email: john.wasserman@noaa.gov

#### **IOC Secretariat**

Dr Thomas GROSS

Programme Specialist GOOS, GSSC, Web Services Intergovernmental Oceanographic Commission of UNESCO

1 rue Miollis

75732 Paris cedex 15

France

Tel: +33 1 45 68 39 92 Fax: +33 1 45 68 58 12 Email: t.gross@unesco.org

#### WMO Secretariat

Mr Etienne CHARPENTIER

Scientific Officer

World Meteorological Organization

Observing and Information Systems Department

**Observing Systems Division** 

World Meteorological Organization

7bis, av. de la Paix

Case Postale 2300

1211 Genève 2

Switzerland

Tel: +41 22 730 82 23 Fax: +41 22 730 81 28 Email: ECharpentier@wmo.int

Task Teams of the Ship Observations Team - See Annex II

#### **ANNEX IX**

#### **BACKGROUND INFORMATION ON SHIP MASKING**

The "ship masking" issue relates to ship owners and masters' concerns with regard to Voluntary Observing Ship (VOS) data exchange, because ship call signs and position data eventually appear on some public web sites. They justify their concerns because of piracy acts in certain regions as well as because of commercial competitiveness reasons (e.g. fisheries). The VOS data appear on the web sites because (i) VOS data are being distributed in real time on the Global Telecommunication System (GTS) of the World Weather Watch (WWW) and made available to all NMHS, (ii) marine data are defined as "essential" data according to WMO resolution 40<sup>1</sup> (Cg-XII), and (iii) "essential" data are provided on a free and unrestricted basis according to this resolution so private companies can legally access the data from NMHS. VOS data which are assimilated in real time by NHMS from the GTS into Numerical Weather Prediction models are essential for the provision of services in support of the protection of life and property and the well-being of all nations, as well as critical for global climate studies. Participation by maritime companies in the VOS scheme is done on a voluntary basis. Because of such concerns, ship owners and masters may withdraw their vessels from the VOS scheme because of the risk of having ship reports, including call signs and positions being made freely available on websites not controlled by NMHSs.

This serious problem, if not adequately addressed, could therefore ultimately lead to a substantial decrease in the number of recruited VOS ships and threaten the programme.

At the same time, unique ship identification is absolutely needed for the following activities:

- (i) **Quality monitoring** (real-time and delayed mode). In order to monitor the quality of series of observations provided by a given ship and in particular to identify ships reporting systematic errors, it is necessary for the monitoring centres to identify the ship in a unique way.
- (ii) **Quality information feedback** to appropriate national focal points, and Port Meteorological Officers (real-time and delayed mode). Ship's identification cross referenced with the list of ships operated by the Members states (i.e. WMO Publication number 47) is required in order to identify the appropriate national focal point or Port Meteorological Officer.
- (iii) Global climate studies (delayed mode). Access to ship metadata is necessary for global climate studies. Metadata are available from WMO publication number 47. It is therefore necessary to crosscheck the ship's unique identification with its corresponding records in the WMO publication.

The Regional Specialized Meteorological Centre (RSMC), Exeter is acting as CBS Lead Centre for monitoring the quality of surface marine observations and is routinely producing a biannual report on such quality as well as providing essential feedback to VOS operators regarding the quality of the data delivered by VOS ships. The MetOffice quality monitoring activities for VOS data are made on real time as well as delayed mode data. It provides for an independent source of quality information regarding ships operated by other countries. The Met Office is also acting as Real-Time Monitoring Centre (RTMC) for the VOSClim project. VOSClim as started providing a high-quality subset of marine meteorological data to support global climate studies. It is essential that the activities of RSMC, Exeter in this regard can be continued under any proposed VOS GTS data distribution scheme.

Restricting real-time ship's position and call sign access to users outside of the World Weather Watch system would satisfy the concerns of ship owners and masters. However, restricting real-

<sup>1</sup> WMO resolution 40 (Cg-XII) states: "...Members shall provide on a free and unrestricted basis essential data and products which are necessary for the provision of services in support of the protection of life and property and the well-being of all nations, particularly those basic data and products, as, at a minimum, described in Annex 1 to this resolution, required to describe and forecast accurately weather and climate, and support WMO Programmes; ... "

time data access to the ship's call sign only would not completely address the concerns of these companies operating ships in data sparse areas where the ship traffic is low and where ships' tracks do appear clearly on plotted maps of VOS observations received from the GTS.

Based on above information and rationale, in 2006 the WMO Executive Council adopted Resolution 7 (EC-LVIII) which recommends (i) Members which, in consultation with ship owners, wish to protect the identity of VOS may implement ship call sign masking, for a trial period of one year, a process which would facilitate open distribution of masked data on the GTS; and (ii) all Members implementing such a process to provide for the secure exchange of ship call signs and reports affected by the masking process, so as to assist in resolving real time monitoring and climate analysis problems.

In 2007, the Executive Council further adopted Resolution 27 (EC-LIX) recommending in particular that Members who, in consultation with ship owners, wish to protect the identity of VOS may extend the trial period for the implementation of their current callsign masking schemes as per Resolution 7 (EC-LVIII). All Members implementing such a process were asked (i) to provide for the secure exchange of ITU callsigns and reports affected by the masking process, (ii) to assist in the timely resolving of real time monitoring and climate analysis problems, and (iii) to minimize the technical implications on the Quality Monitoring of Marine Data set by the Commission for Basic System (CBS) Lead Centre. The Resolution also asked the Secretary-General, to continue the High Level Dialogue, involving affected Members, the International Maritime Organization, the International Chamber of Shipping, shipping companies, and other relevant Organizations and technical commissions (e.g., JCOMM, CBS and CCI), in order to review the implementation and impact of masking.

In compliance with Resolution 27 (EC-LIX), the following masking schemes and terminology have been proposed by the SOT:

**SHIP masking**: A generic call sign using the four letters "SHIP" is used in place of the ship's call sign in FM-13-XI Ext. SHIP reports that are distributed on the GTS.

**MASK**: the ship's call sign is masked using a unique identification number in place of the real ship's call sign in FM-13-XI Ext. SHIP reports that are distributed on the GTS. This unique identification number is allocated nationally or regionally. Allocation of unique numbers is coordinated regionally in case a group of countries from a region agrees to use the same scheme. The name of the NMHS recruiting country (i.e. not the country of the ship's registration) can<sup>2</sup> be part of the masked call sign. To avoid confusion with ODAS and buoy numbers, the unique Identification Numbers should start with an alphabetic letter.

**ENCODE**: The actual call sign plus the date/time groups are encoded (encrypted) within the VOS reports issued by the ships (date/time is included in the encrypted part to make that group vary from one report to the next); the date/time group is also being provided separately without encryption to permit use of the observations by users outside of the WMO community. Traditional open-source encryption methods use a public key for encoding and a private key for decoding. Private key is known by all WMO Members but is not made available outside of the meteorological community.

**REAL**: The actual (real) ship's call sign is used in FM-13-XI Ext. SHIP reports that are distributed on the GTS.

- 64 -

<sup>2</sup> Perhaps the SOT should discuss whether indicating the country name should be mandatory or whether for example the first two characters should provide for the country name with letters XX for example being used for those recruiting countries reluctant to show their names as part of the identification.

#### ANNEX X

#### CRITERIA USED FOR THE MONITORING OF VOS AND VOSCLIM DATA

## 1) CRITERIA USED BY THE RSMC, EXETER, FOR MONTHLY MONITORING OF MARINE **SURFACE OBSERVATIONS (INCL. VOS DATA)**

Monitoring procedures

Period :One calendar month.

Data monitored :Reports from each unique identifier for ships,

fixed buoys and platforms.

Standard of comparison :Background field from Exeter global model.

Observation times :All hours

:Mean sea level pressure (hPa). :Wind speed  $(ms^{-1})$ . Elements monitored

:Wind direction (degrees). :Air temperature (°C). :Relative Humidity (%).

:Sea surface temperature (°C).

Parameters monitored

NOBS :Number of observations received, excluding duplicates.

%GE :Percentage of observations with gross errors. %REJ :Percentage of observations flagged, excluding

those with gross errors.

:Standard deviation of difference of observations from SD

background values, excluding those with gross errors.

:Mean difference of observations from BIAS

background values, excluding those with gross errors

(N.B. a positive bias indicates the wind observation is veered to the background).

RMS :Root Mean Square difference of observations from

background values, excluding those with gross errors.

GROSS ERROR LIMIT :15 hPa (pressure)

> :25 ms<sup>-1</sup> (vector wind) :15 °C (air temperature) :50% (relative humidity)

:10 °C (sea surface temperature)

SELECTION CRITERIA :NOBS >= 20 , and one or more of the following:

> 1.Bias 4 hPa (pressure)  $5~\mathrm{ms}^{-1}$ (wind speed) >= 30 degrees (direction) >=

4  $^{\circ}$ C (air temperature) >= (relative humidity) 15% >=

3 °C (SST) >= 2.SD 6 hPa >= (pressure)

80 degrees (direction) >= 6 °C (air temperature) >= 25% (relative humidity) >=

5 °C (SST) >= 25 3.PGE >=

N.B. Observations of wind direction are only included in the wind direction statistics if the observed or background wind speed is greater than 5 ms<sup>-1</sup>

#### 2) CRITERIA USED BY THE RTMC FOR VOSCLIM SUSPECT LIST

Monitoring centre: Met Office, UK.

All VOS-Clim ship data are monitored: against background 6-hour forecast fields

for all variables except SST, for which analyzed fields from the previous day are used.

#### Key to table below

\_\_\_\_\_

NumObs : number of observations from the ship during the month

\*GE : percentage of obs with gross errors (for GE limits see below)

StdDvn : standard deviation of obs-background, excluding obs with gross errors

Bias : mean obs-background, excluding obs with gross errors

RMS : root mean square of obs-background, excluding obs with gross errors

Suspect selection criteria for each variable:

At least 20 observations from the ship and one or more of the following:-

%GE > 10%

|Bias| > Bias limit (see below)
StdDvn > StdDvn limit (see below)

Limits:	Press.	Wind Speed	Direct.	Air Temp.	Rel.Hum.	SST
	(hPa)	(m/s)	(deg)	(deg C)	(%)	(deg C)
Bias limit	2.5	5	30	2.0	12	2.0
StdDvn limit	5.0	10	60	4.0	20	4.0
GE limit	15.0	25	150	10.0	50	10.0

# **ANNEX XI**

# **SOT IMPLEMENTATION PLAN**

No.	Ref.	Туре		Ву	Time frame	Performance Indicator (if applicable)
1	2.3.3(ix) 3.1.11(x) 5.1 5.4.1 5.4.3	Capacity Building	Organize regular (every 3-4 years) PMO workshops as an efficient mean of realizing the JCOMM PANGEA concept. Organize scientific and technical workshops together with SOT Sessions	SOT	Every 4 years	Actual frequency of workshops
2	5.4.2	Capacity Building	Add to the repositories of educational resources on websites such as Ocean Teacher the materials developed for Capacity Building workshop (e.g PMO, Scientific and Technical workshops)	SOT	Ongoing	Number of SOT materials on OceanTeacher
3	7.6(f) SOT- 7/3.1.3.2(f)	Capacity Building	To lead the SOT Pilot Project for the Indian Ocean, set up a Steering Team tasked to develop a workplan for the Pilot Project, and to report at the next SOT Session on the outcome	Kenya	SOT-8	
4	3.3.10	Capacity Building/ASAP	Provide advice and assistance to new ASAP operators	ASAP	Ongoing	Number of new ASAP programmes
5	SOT-5/III- 2.1.1.5	Data Management/Data Collection	NMHS operating VOS AWS to make arrangements to ensure that all observations, including hourly observations are inserted onto the GTS for global dissemination	VOS	Ongoing	Percentage of hourly observations from VOS distributed on GTS
6	4.6.5	Data Management/Delayed mode	The SOT and the associated programmes will actively encourage all ship operators to forward their data to one or other of the responsible global archives.	SOT	Ongoing	Evolution of archived ship observations within ICOADS
7	4.11.5	Data management/Delayed mode	Distribute the TSG software that has been developed by IRD –France- to produce the delayed mode dataset.	SOT	Ongoing	
8	4.6.4 7.7(c) SOT- 6/9.4.5(1) SOT-	Data Management/Delayed mode	To follow closely and take an active role in the development of the MCDS (see for example the final report of the 4 <sup>th</sup> Session of the ETMC), and make sure that delayed mode and historical ship data will comply	ETMC & SOT members	2020	MCDS in place

	7/3.1.3.3(c)		with the requirements of the MCDS. Team members, may also consider collaborating with the ETMC through participation in its Task Team on the MCDS so that the SOT requirements are also considered in these developments			
9	SOT-5/I- 2.1.6	Data Management/Delayed mode	to contribute to feeding the JCOMM extreme wave database events when such events are observed by data buoys and are recorded by Team Members	SOT	Ongoing	Number of wave records from ships in extreme wave database
10	3.4.13	Data Management/Ferrybox	In situ TAC Ferrybox data of the EU Project MyOcean should be made available at least in delayed mode	Ferrybox	Ongoing	Number of Ferrybox ships reporting in delayed mode to ICOADS
11	3.4.20	Data Management/GTS	Efforts will continue by the SOT and the associated programmes to involve other ship operators in the work of the SOT, and to ensure, where appropriate, that their ship data are made available to the wider community, in near real-time if possible.	SOT	Ongoing	Number of ships from associated programmes reporting on GTS
12	2.2.3(v)	Data Management/GTS	Include VOS ocean surface current data as part of the BUFR template for VOS data	TT-TDC	2013	Number of ocean surface current data distributed on GTS
13	3.4.18	Data management/GTS	Distribute surface weather observations of GO-SHIP using SAMOS on the GTS	GO-SHIP	2015	Number of GO-SHIP vessels using SAMOS reporting on GTS
14	4.1.2	Data management/GTS	E-logbook software should be used as much as possible whenever manual VOS observations are made	VOS	Ongoing	Percentage of e-logbook in VOS fleet
15	4.4.2	Data Management/GTS	Complete migration to table driven codes	TT-TDC, SOT, VOS, SOOP, ASAP		Percentage of VOS, SOOP, and ASAP ships reporting in BUFR
16	4.5.4	Data Management/GTS	Propose ship's identification encryption scheme for ship-based observations distributed on GTS using BUFR	TT-Masking	2012	Encryption achieved
17	4.9.2(ii)	Data Management/GTS	ASAP ship operators should try to update their transmission systems in order to be able to transmit high-resolution BUFR messages	ASAP	ASAP	Percentage of ASAP ships distributing HR data
18	4.10.4	Data Management/SOOP	National funding bodies should consider on- going funding of scientific QC of upper ocean thermal data from SOOP a high	SOOP	2015	Global QC system implemented

			priority because of the importance of this data globally.			
19	SOT- 7/9.1.7.5(i)	Data Management/GOSUD	To better identify the vessels that report data on a regular basis through the GTS and recommend them to report data directly to the GDAC in addition to the GTS	GOSUD	ongoing	
20	SOT- 7/3.1.2.1	Governance	To take relevant WMO and IOC Executive Bodies decisions into account when developing their activities in support of the Team	SOT members	ongoing	WMO & IOC Operating Plans
21	2.2.3(i) 3.3.6 3.3.10	Implementation/ASAP	Investigate potential co-operations with other Met Services to set up and operate ASAP stations on board merchant vessels in line service, and encourage joint ventures to implement new ASAP observing programmes (e.g. work effectively with countries adjacent to data-sparse ocean areas to find potential ASAP operators with routes through these areas). Increase number of ASAP profiles through consolidating the ASAP Programme and through enhanced cooperation with institutions operating Research Vessels, and with the navies.	ASAP	2012- 2015	Number of ASAP profiles reported on GTS per year
22	5.6.1 5.2.4	Implementation/Collaborations	Develop cooperation with Argo, DBCP, and other partners in the view to assist them in their activities using ship resources Encourage the operators of other observing and satellite data collection systems to make full use of the SOT's experience and expertise in these areas	SOT	2012	Ship coordinator recruited
23	SOT-5/I- 2.5.6-(v)	Implementation/Collaborations	Provide any ocean instrument deployment opportunities to the Technical Coordinators at JCOMMOPS using support@jcommops.org	SOT	Ongoing	Number of deployment opportunities available at JCOMMOPS
24	6.2.4 SOT-5/IV- 2.4.3 SOT- 6/13.3.5.2	Implementation/Collaborations	to consider contributing to the Trust Fund for consumables	SOOP	Ongoing	Funds available in TF

25	SOT- 7/3.3.7(i) SOT- 7/3.3.7(ii)	Implementation/Collaborations	To maintain the VOS website, including the list of international Port Meteorological Officers in <b>Find-a-PMO</b>	SOT Chair	Ongoing	PMO webtool up to date
26	SOT- 6/12.2.5	Implementation/Collaborations	Provide the VOS website webmaster (currently Graeme Ball) with links of national VOS or PMO web sites for their inclusion in the VOS website	VOS National Focal Points	Ongoing	
27	5.2.6 6.1.1	Implementation/Coordination	Contribute funding to the SOT Technical Coordinator's position, and to JCOMMOPS in order to assure enhancement and sustainability of those functions.	Members/Member states	Ongoing	Sustained SOT TC position
28	SOT- 7/11.1.17(i)	Implementation/Coordination	To encourage SOT participating countries to augment their contribution to JCOMMOPS for eventually achieving appropriate support to the ship-based observations programme	SOT chair	ongoing	
29	3.4.12	Implementation/Ferrybox	Continue and expand to shelf seas the monitoring of air-sea fluxes of carbon dioxide (CO <sub>2</sub> ) by FerryBoxes	IOCCP	Ongoing	
30	3.4.3(1)	Implementation/IOCCP	Start a systematic gathering of information on ship, and their routes within the carbon community, and coordinate these efforts with other observational networks	IOCCP	2012	Information available
31	3.4.5	Implementation/IOCCP	Follow guidelines from the OceanOBS'09 Community White Paper by Hood <i>et al</i> , Ship-based Repeat Hydrography: A strategy for sustained global program <sup>1</sup> .	IOCCP	Ongoing	
32	3.4.19	Implementation/OceanScope	Build a future OceanScope program based on existing infrastructure and institutions, including the work of the SOT in order to eventually present a unified voice of all actors in ocean observations from commercial ships to the shipping industry.	OceanScope	2015	Program in place
33	7.5	Implementation/Polar	While ship routes are now becoming open from time to time because of global warming, the SOT is committed to contribute to the Implementation phase of the GCW (2012-2019) by recruiting ships sailing in the polar regions	SOT	Ongoing	Number of ships reporting form polar regions

 $<sup>1\</sup> https://abstracts.congrex.com/scripts/jmevent/abstracts/FCXNL-09A02a-1661346-1-cwp2A09.pdf$ 

			p	-		
34	3.4.7	Implementation/SAMOS	Select a subset of the RVs participating in SAMOS to develop and test procedures for placing SAMOS data on the GTS	SAMOS	2014	Number of SAMOS ships reporting on GTS
35	3.4.9	Implementation/SAMOS	Follow guidelines from the following OceanOBS'09 Community White Papers:  Smith et al, The Data Management System for the Shipboard Automated Meteorological and Oceanographic System (SAMOS) Initiative <sup>2</sup> .  Smith et al, Automated Underway Oceanic and Atmospheric Measurements from Ships <sup>3</sup> .	SAMOS	Ongoing	
36	3.0.4 5.3.3	Implementation/Ship recruitment	Developed ship recruitment strategies, which optimize the expenditure of available resources, and which allow accurate and credible prediction of future resource requirements, and their relation to declared objectives	SOT	2015	Ship recruitment strategy available
37	3.1.11(i) 5.3.2 SOT-5/III- 4.2.4 SOT- 7/7.1.1.11	Implementation/Ship recruitment	Encourage maritime Members, particularly those in the southern hemisphere, to recruit VOS that travel to data-sparse areas, such as vessels proceeding to the Antarctic, or making regular voyages across the central and south-eastern Pacific Ocean, and to consider installing AWS systems on suitable ships.  Investigate the option of establishing PMO		Ongoing	Number of ships reporting from the Southern Hemisphere Number of ships reporting from Arctic reigon
38	3.1.11(xi) SOT-5/III- 3.1.8 SOT- 6/9.1.1.7	Implementation/Ship recruitment	offices in the Arctic region and discuss with maritime companies as appropriate Encourage national award schemes to ships and or ships' officers as recognition for high standards in taking, recording and reporting observations.  Consider performance rankings when issuing awards to their individual VOS fleets	SOT	Ongoing	Number of awards distributed to ships
39	3.1.11(xviii)	Implementation/Ship recruitment	Encourage all research vessels to transmit meteorological observations in real-time	SOT	Ongoing	Number of RV reporting on GTS

<sup>2</sup> https://abstracts.congrex.com/scripts/jmevent/abstracts/FCXNL-09A02a-1710333-1-cwp4c12.pdf 3 https://abstracts.congrex.com/scripts/jmevent/abstracts/FCXNL-09A02a-1661876-1-cwp4a11.pdf

40	3.1.11(xix)	Implementation/Ship recruitment	Organise an international meeting with active participation of the World Meteorological Organization (WMO), the International Maritime Organization (IMO), the International Chamber of Shipping (ICS) and the Intergovernmental Oceanographic Commission (IOC) of UNESCO to emphasise the importance of VOS observations	WMO Secr.	2015	High Level meeting organized
41	5.3.3	Implementation/Ship recruitment	Actively pursue additional strategies for the recruitment of ship, recognizing that the issue of funding and associated logistical effort will have to be tackled.	SOT	Ongoing	Ship recruitment strategy available
42	SOT- 7/5.2.5.7(iii)	Implementation/Recruitment	To work with the SOT to help recruit ships for participating in the VOS, SOOP, or ASAP, and to liaise with the Chair of the TT-VOSRPP in this regard	WOC	Ongoing	
43	SOT- 7/7.3.1.14(iv)	Implementation/Recruitment	To ensure that any masked call signs that may be assigned to Ancillary ships are referred to the Task Team on Callsign Masking for approval	SOT TC	ongoing	
44	SOT- 7/7.3.1.14(v)	Implementation/Recruitment	To ensure that monitoring information and qc tools are made available and are applied by shipping companies that have volunteered Ancillary class ships to participate in the Pilot Project	SOT TC	ongoing	
45	SOT- 7/7.3.1.14(vi)	Implementation/Recruitment	To provide input to the TT-VRPP on the operation of the Ancillary PP to assist decisions being made on the need to formally introduce the new VOS Ancillary class at SOT-8	SOT TC	ongoing	
46	SOT- 7/7.3.1.14(ix)	Implementation/Recruitment	To produce and disseminate monthly monitoring statistics for Ancillary (and if necessary Ancillary AWS) Pilot Project ships, as a separate 'Not Assigned' list	RSMC	ongoing	
47	2.1.3(iv)	Implementation/SOOP	Sustain the Ship of Opportunity XBT/XCTD transoceanic network of about 40 sections.	SOOP	2012- 2015	Data submitted to archive. Percentage coverage of the sections.
48	3.2.6	Implementation/SOOP	Follow guidelines from OceanOBS'09 Community White Paper by Goni <i>et al</i> , the	SOOP	Ongoing	

			-			
49	SOT- 7/8.1.1.8(i)	Implementation/SOOP	Ship of Opportunity Programme <sup>4</sup> . To strongly support the maintenance of the XBT network currently in place by dedicating financial resources, sharing logistics and	SOOPIP members	ongoing	
50	SOT-7/9.3.3	Implementation/SOOP	equipment, for its implementation All SOOP ships should make VOS observations, and in that case record the ship metadata through WMO Publication No. 47	SOOPIP members	ongoing	
51	SOT- 7/5.1.2.3	Implementation/SOT	To take the following into account when planning their national ship observation programme activities: (i) to make sure that the gaps identified in the Statement of Guidance for Ocean Applications are taken into account; (ii) to address all ocean observations related actions of the EGOS-IP, and actions No. 49, 51, and 58 in particular; and (iii) to make precipitation measurements from ships whenever possible	SOT members	Ongoing	EGOS-IP indicators
52	2.1.7(i) 5.1	Implementation/SOT	Develop metrics of intensity of effort in maintenance of the observing networks - on the Port Meteorological Officers (PMO) network, on VOSClim class growth, or on SOOP line maintenance, recalling the need to keep the metrics simple to calculate.	SOT Chair	2013	Metrics available
53	2.1.7(iv)	Implementation/SOT	Encourage development at JCOMM level of metrics dealing with data quality and flow from VOS and from SOOP		2013	Metrics available
54	1.5	Implementation/Strategy	The SOT will regularly review its mission in the light of changing research, organizational and operational imperatives, and will update its Implementation Strategy and its terms of reference as appropriate. The SOT will continue to explore ways to expand its membership, in particular through enhanced links with countries operating ship observing fleets supporting WMO and IOC applications.	SOT	Ongoing	SOT Implementation Strategy up to date
55	2.1.4	Implementation/VOS	Develop and implement the VOS according	VOS & PMOs	2012-	Annex IV

 $<sup>4 \</sup>quad https://abstracts.congrex.com/scripts/jmevent/abstracts/FCXNL-09A02a-1674371-1-cwp1674371.pdf$ 

	2.1.3(1) 2.2.3(ii) 3.1.11(viii) 5.3 SOT-6/7.7.3 SOT- 6/7.1.1.4 SOT-6/ 7.2.1.3 SOT- 7/7.2.2.8		to the performance indicators proposed by SOT Improve the number and quality of climate-relevant marine surface observations from the VOS [for both marine meteorological and oceanographic Essential Climate Variables]. Improve metadata acquisition and management for as many VOS as possible through VOSClim, together with improved measurement systems. Encourage more recruitment of VOSClim class vessels Follow example of the UK to upgrade ships to the VOSClim standard		2015	
56	SOT- 7/7.2.2.6	Implementation/VOS	Monitor compliance of their national fleets with KPI criteria for an 'active' VOS should be set at 20 observations per month	VOS	Ongoing	
57	3.1.11(iii)	Implementation/VOS	Encourage the automation of observations and reporting, and increase the number of AWS installed onboard ships to 500.	VOS	2012- 2015	Number of AWS installed on VOS
58	3.1.12	Implementation/VOS	Follow guidelines from OceanOBS'09 Community White Paper by Kent <i>et al</i> , the Voluntary Observing Ship Scheme <sup>5</sup> .	VOS	Ongoing	
59	SOT- 6/9.1.1.9	Implementation/VOS	JCOMMOPS REAL vs. MASK Database needs to be kept up to date. VOS operators using REAL masking scheme to provide quarterly up to date information on REAL vs MASK to JCOMMOPS	VOS	Ongoing	
60	3.3.9	Implementation/ASAP	Collaborations between meteorological services are also encouraged to set up and operate ASAP stations on board merchant vessels in line service	ASAP	Ongoing	
61	3.3.10	Instrumentation/ASAP	Design more robust, automated and deck- based launching devices	ASAP	2015	New launching devices available
62	3.4.14	Instrumentation/Ferrybox	Consolidate FerryBox systems into operational Marine Core Services (MCS), and investigate how to find a mechanism for a sustainable funding of such "routine measurements" in order to guarantee the long-term operation.	Ferrybox	2015	

 $<sup>5 \</sup>quad \text{https://abstracts.congrex.com/scripts/jmevent/abstracts/FCXNL-09A02a-1664333-1-cwp4a07\_rev1.pdf}$ 

63	2.3.3(iii) SOT- 6/10.2.1(3)	Instrumentation/Intercomparisons	Contribute to development of JCOMM guidelines for marine instrument intercomparisons	TT-IS	2015	JCOMM Guidelines for marine instrument intercomparisons available
64	2.3.3(v)	Instrumentation/Manufacturers	Participate in the HMEI	Manufacturers	Ongoing	Number of ship observation instrument manufacturers participating in HMEI
65	2.1.3(iii)	Instrumentation/Plankton	Establish plan for, and implement, global Continuous Plankton Recorder (CPR) surveys [towed from commercial vessels]. Note: Sir Alistair Hardy Foundation for Ocean Science (SAHFOS) had prepared a proposal to expand the CPR network globally, which if successful would create a focal point for CPR observations.	SOOP	2013	Publication of internationally agreed plans; establishment of agreements/frameworks for coordination of sustained global Continuous Plankton Recorder surveys; implementation according to plan.
66	SOT- 6/10.2.5	Instrumentation/Radiometers	Install infrared radiometers on-board ships and sustain such observations in the view to support Satellite calibration and validation strategies and provide observations which are independent of individual satellite instrument programmes to ensure the ability to link climate records across potential satellite data gaps	SOT	Ongoing	to plan.
67	2.3.3(i) 3.1.11(v) 7.7(a) SOT- 7/3.1.3.3(a)	Instrumentation/Practices	Review WMO and IOC Publications to make sure they reflect state of the art SOT practices  Prepare comprehensive guidance on observing procedures to vessels of the VOS to help standardise observing practices among national observing fleets  To review ocean data standards submitted through the JCOMM-IODE Ocean Data Standards Process (ODS <sup>6</sup> )	TT-IS	2015	Number of publications updated
68	3.4.8	Instrumentation/Practices	Enhance and implement professional development materials for marine technicians on RVs.	SAMOS & SOT	Ongoing	Materials available on SAMOS web site under "Training".
69	4.4.4	Instrumentation/Practices	To identify ship-based related practices elements of the Manual on Codes, identify	TT-IS	2012	Practices included in appropriate

<sup>6</sup> http://www.oceandatastandards.org/

			appropriate publication(s) to which the identified observation practices should be relocated, and make recommendations to the CBS OPAG-IOS as appropriate for inclusion in observing standards documentation			documentation
70	4.4.6 4.4.7 4.4.8 SOT- 6/9.2.4.4(3) SOT-6/9.3.4 & 9.3.8	Instrumentation/Practices	Follow the recommendations from the ETMC <i>ad hoc</i> group on data preservability regarding Observing practices and the shipboard recording of observations	SOT	2015	Recommendations followed and data preserved
71	3.4.4	Instrumentation/Salinity	Establish a collaboration of the SOT with the IOCCP to permit real-time distribution of SST and SSS data on the GTS (e.g. things would be facilitated if SOT members could support the cost of transmitting these data from ship to shore, and assist for their automatic quality control, encoding in appropriate GTS formats, and effective GTS distribution in real-time)	SOT, IOCCP	2015	Number of IOCCP ships reporting SST/SSS data on GTS
72	2.1.3(ii) 4.11.3	Instrumentation/Salinity	Increase the number of vessels reporting sea-surface salinity to complement similar observations provided by Argo profiling floats, surface drifting buoys, tropical moorings, reference moorings. Very few ships currently possess this capability, and it will become an area for further research and development. In situ salinity measurements will be of great value in developing the sensors and algorithms for salinity determination by satellite.  Enlarge GOSUD partnership (objective for 2012-2013 is to recruit research vessels that could transmit SSS data either in near real time or after the ship reached the port. This could be either non quality controlled data or processed in delayed mode data; SOT members are invited to support the project by distributing information on GOSUD in	VOS, SOOP, GOSUD	2013	Number of SSS observations available at International Data Centres.

73	2.1.6 3.1.11(ii) SOT- 7/5.2.4.6	Instrumentation/SST	their country; Potential contributors can be identified either by providing data to the project or by providing scientific or data management expertise that could enhance the quality of the GOSUD dataset and /or enlarge the network.) Establish a Pilot Project for providing high resolution SST data from ships Encourage the use of hull-attached temperature sensors for the measurement of sea-surface temperature To take into account the recommendations from GHRSST to OCG-4 regarding the provision of in situ observations to GHRSST (see Annex XVIII of SOT-7 final report)		2013	Number of ships reporting HRSST
74	2.3.3(iv) 7.6(h) SOT- 6/10.2.1(4) SOT- 6/10.2.3 SOT- 7/3.1.3.2(h)	Instrumentation/Traceability	Use the facilities offered at the WMO-IOC Regional Marine Instrument Centres (RMIC) in the view to ensure better traceability of ship observations to international standards Participate at the RMIC workshops once organized	SOT	Ongoing	
75	SOT- 7/7.2.4.3	Instrumentation/Visual-obs	To encourage the officers on ships with AWS systems with facility to manually add the traditional visual observations to do so	VOS FPs	Ongoing	
76	2.2.3(iv)	Instrumentation/Waves	Increase wave measurements from ships (mainly visual observations), particularly from open ocean areas, in the Southern Ocean, and the tropics	TT-IS	2013	Number of wave observations from ships in the Southern Ocean and the Tropics
77	3.1.11(ix)	Instrumentation/Wind	Derive an acceptable standard scale of Beaufort wind speed equivalents	VOS	2015	Standard scale of Beaufort wind speed available
78	4.3.3	Metadata/ASAP	Develop an instrument/platform metadata collection scheme for ASAP	ASAP	2015	ASAP metadata collection scheme in place
79	2.3.3(vi) 7.7(b) SOT- 6/10.2.1(6) SOT- 7/3.1.3.3(b)	Metadata/Discovery	Members holding ship observation data sets, including in particular those collected through the associated programmes (IOCCP, GO-SHIP, FerryBox, OceanScope, etc.), to provide the corresponding discovery metadata in the appropriate search standard	SOT	2015	Ship observation datasets interoperable with ODP and/or WIS

			ISO 23950, and discovery metadata standard ISO 19115, and make them available through the WMO Information System (WIS) or the IODE Ocean Data Portal (ODP)			
80	3.1.11(iv) 4.3	Metadata/Instrumentation	Investigate with real-time monitoring centres the value of including the height or depth of observed parameters	SOT	2013	
81	3.1.11(xiv) 3.1.11(xv) 4.3 5.1.1 SOT-5/III- 2.5.1.3 SOT- 6/6.4.6(7)	Metadata/Instrumentation	Encourage Members to submit each quarter, but preferable monthly all metadata that are required in WMO Publication No. 47 WMO to maintain an up-to-date listing of all VOS ships, name, call sign, country of recruitment etc. so that a PMO may know the status of a ship before visiting it. Members to use the VOS Pub-47 metadata generation tools within their own NMS as appropriate.	VOS, WMO Secr.	Ongoing	WMO Publication 47 up to date
82	SOT- 7/7.2.2.14	Metadata/Instrumentation	To ensure that the VOSClim DAC are also notified of any changes to VOSClim ships when updating their metadata on the E-SURFMAR metadata database, or when submitting metadata lists to WMO		ongoing	
83	SOT- 7/7.2.4.2 SOT- 7/7.2.2.17	Metadata/Instrumentation	To ensure that metadata for their automated VOS ships is maintained up to date in the E-SURFMAR metadata database, and in their WMO Pub 47 submissions  To check that the digital imagery and drawings required for both active and inactive VOSClim ships is up to date in the E-SURFMAR metadata database	VOS FPs	ongoing	
84	SOT- 7/7.2.1.5	Metadata/Instrumentation	To check the list of unidentified ships on the database and to ensure that the metadata for these ships is recorded in their WMO Pub 47 submissions, as well as on the E-SURFMAR metadata database		ongoing	
85	SOT- 7/7.3.1.14(iii)	Metadata/Instrumentation	To liaise with Ancillary Ship Masters and parent companies (and with VOS Focal Points where appropriate), to gather and check the accuracy of Ancillary metadata prior to entering such information into the E-	SOT TC	ongoing	

86	4.10.5 SOT- 6/12.1.4 SOT- 7/8.1.1.8(iii)	Metadata/SOOP	SURFMAR database The SOT urges the SOOP operators to regularly provide the SOT Technical Coordinator at JCOMMOPS as soon as possible with the required SOOP metadata permitting the compilation of the SOOP survey	SOOP	Ongoing	
87	SOT- 6/10.2.1(2)	Metadata/Instrumentation	Make sure that instrument/platform metadata related to ship-based observations are properly collected and made available through the appropriate channels, taking particular attention to SST and SSS data	SOT members	Ongoing	
88	4.2.2	Metadata/Satcom	to use the list of approved "prST" <sup>50</sup> communication types when submitting their national VOS lists to WMO Publication No. 47	VOS operators	Ongoing	
89	3.1.11(vi) 3.1.11(vii) 3.1.11(xii)	Monitoring	Monitor observations in real-time and drawing to the attention of the appropriate Members any deficiencies in accuracy. Extend real-time monitoring systems to cover all variables required for surface flux calculations. Keep under review the flow of meteorological data from ships to ensure the most efficient method of providing world-wide climatological data to users	RSMC, RTMC, JCOMMOPS	Ongoing	
90	SOT- 7/3.3.10	Monitoring/ASAP		ASAP	Ongoing	
91	SOT- 7/4.9.2(i) SOT- 7/9.1.5.6(i)	Monitoring/ASAP	ASAP ship operators should be very careful about setting their software to prevent incorrect positioning of the launching point.	ASAP	Ongoing	Percentage of successful launches
92	4.7.7 SOT- 6/7.1.1.5	Monitoring/VOS	VOS Operators are encouraged to become familiar with the UK Metoffice and E-SURFMAR quality monitoring tools, and use them as appropriate. In particular, noting that the E-SURFMAR tools can reference a particular ships, VOS operators should check the metadata of their VOS ships within the E-SURFMAR database and make	VOS Operators	Ongoing	

93	4.7.2 SOT- 6/7.2.1.6 SOT- 6/9.1.1.12 SOT- 7/9.1.1.8 (iii) SOT- 7/9.1.2.5(ii)	Monitoring/VOS	changes directly if necessary, or submit corrected Pub47 metadata to WMO. National VOS Programme Managers should ensure that the monthly monitoring statistics and the VOSClim suspect list are provided to PMOs for immediate action as necessary PMOs to contact ships on monthly suspect lists to rectify any problems	VOS Operators & PMOs	Ongoing	
94	2.1.7(v)	Monitoring/VOS	Identify tracking of poorly-covered VOS areas to target ship recruitment for global coverage - through reinforcement of new efforts at JCOMMOPS.	JCOMMOPS	2012- 2015	Number of ship obs. In Southern Hemisphere
95	5.7.1	Outreach	Continue to offer every possible support to other groups	SOT	Ongoing	Number of programmes associated to SOT
96	SOT- 7/6.3.3(v)	Outreach	To submit suitable newsworthy articles, and PMOs are encouraged to make suitable copies available to visiting VOS		ongoing	
97	2.3.3(vii) SOT- 6/10.2.1(7)	Quality Management	Comply with the WMO Quality Management Framework (QMF) and quality management principles	SOT	Ongoing	
98	2.1.7(iii)	Requirements	Encourage the Southern Ocean Observing System (SOOS) and OOPC to develop an observing strategy for the seasonal ice and under-ice zones;	SOT Chair	2013	Strategy on seasonal ice and under-ice zones available
99	2.1.5	Requirements/SOOP	investigate how to reconcile ocean heat content, sea level, and energy identified imbalances, with focus on the error budget and sampling requirements (attempt to involve both the scientific community and funders of the ocean observing system, in a pilot activity to better engage funders)	XBT Science Team	2012- 2015	Metrics to be proposed
100	2.1.7(ii)	Requirements/SOOP	Develop XBT-based indices of currents and subsurface ocean state, and think about how they link to climate impacts on land, as a way of boosting interest in the climate community in XBT data.	XBT Science Team	2013	Number of indices
101	SOT- 7/8.2.2.2(iii)	Requirements/SOOP	To complete and maintain a dedicated web page hosted at AOML with information about	SOOPIP members, XBT-	Ongoing	

102	2.3.3(viii)	Satcomm	the XBT Science Team, and with products on ocean currents and meridional heat transport, distribution of quality control data (e.g. with links to data distribution centers). The web page should also clearly describe recommendations for XBT data corrections, meetings and links to various XBT sites Participate in the international forum of users of satellite data telecommunication systems for environmental use once established		Ongoing	
103	3.1.11(xvi) 3.1.11(xvii) 5.1	Satcomm	Encourage PMOs to collect INMARSAT C numbers at recruitment in the event that contact with the ships is necessary to check an observation, advise on correct coding procedures or request additional observations in storm or Tropical Cyclone conditions  WMO to maintain an up-to-date list of INMARSAT Land Earth Stations (LES) that accept observations free of charge to the ship, as well as the special access codes required to lodge ship's weather reports with LES	VOS	Ongoing	SAC41 list of codes up to date
104	3.3.10	Satcomm	Improve efficiency in communicating data	SOT	Ongoing	
105	4.2.1	Satcomm	Use increasingly high data rate satellite data telecommunication on-board ships (e.g. Iridium)	SOT	Ongoing	
106	3.1.11(xiii)	Technology	Keep Members informed of advances in technology in the taking and transmission of ships' observations by means of technical notes and similar publications	SOT	Ongoing	Number of relevant publications/documents
104	5.5.1	Technology development	Foster the creation of Task Teams and Pilot Projects as an efficient way of meeting the SOT objectives within resource constraints.	SOT	Ongoing	Number of Task Teams and Pilot Projects

# **ANNEX XII**

# **PUBLICATIONS AND REFERENCES**

No.	Title	Web
WMO No. 558	Manual on Marine Meteorological Services	
WMO No. 471	Guide to Marine Meteorological Services (Chapter 6 describing the VOS Scheme is available on the	$\sqrt{}$
WMO No. 8	Guide to Meteorological Instruments and Methods of Observation	$\sqrt{}$
WMO No. 544	Manual on the Global Observing System	<u> </u>
WMO No. 488	Guide to the Global Observing System	$\sqrt{}$
IOC Manuals	GTSPP Real-Time Quality Control Manual	$\overline{\checkmark}$
and Guide No.	·	_
22, 2010		
edition		
JCOMM TR	Recommended algorithms for the computation of marine meteorological	$\sqrt{}$
No. 63	variables	1
JCOMM TR	Ship Observations Team Implementation Strategy	<u>√</u>
No. 60	(this document)	1
JCOMM TR	VOS Framework document	<u>√</u>
No. 4, rev. 2		1
	Users guide for thermosalinograph installation and maintenance aboard	$\sqrt{}$
	a ship	1
	XBT Best Practices Guide	<u> </u>
	XBT fall rate report	

# SOT Annual Reports

JCOMM TR	Title	Web
No.		
69	Ship Observations Team (SOT) - Annual report for 2012	$\frac{}{l}$
60	Ship Observations Team (SOT) - Annual report for 2011	$\frac{}{}$
54	Ship Observations Team (SOT) - Annual report for 2010	X
51	Ship Observations Team (SOT) annual report for 2009	$\frac{}{}$
46	Ship Observations Team (SOT) annual report for 2008	<u>√</u>
41	Ship Observations Team, Annual report for 2007	$\underline{}$
36	Ship Observations Team, Annual report for 2006	$\underline{}$
32	Ship Observations Team, Annual report for 2005	
26	Automated Shipboard Aerological Programme (ASAP) - Annual Report for 2003	( <u>.doc</u> ) ( <u>.pdf</u> ), p. <u>4</u> , <u>5</u> , <u>6</u>
19	Automated Shipboard Aerological Programme (ASAP) - Annual Report for 2002	( <u>.doc</u> ) ( <u>.pdf</u> ), p. <u>4</u> , <u>5</u> , <u>6</u>
15	Automated Shipboard Aerological Programme (ASAP) - Annual Report for 2001	( <u>.doc</u> ) ( <u>.pdf</u> ), pp. <u>4, 5, 6</u>
12	Automated Shipboard Aerological Programme (ASAP) –	( <u>.doc</u> ) ( <u>.pdf</u> ) Pages 2 ( <u>.xls</u> ), 4
	Annual Report for 2000	( <u>.pdf</u> ), 23 ( <u>.qif</u> ), 24 ( <u>.qif</u> ), 25
	•	( <u>.gif</u> ), 26 ( <u>.gif</u> ), 27 ( <u>.gif</u> ), 28
		( <u>.gif</u> ), 29 ( <u>.gif</u> ), 30 ( <u>.gif</u> ), 31
		( <u>.gif</u> ), 32 ( <u>.gif</u> )
6	Automated Shipboard Aerological Programme (ASAP) –	( <u>.doc</u> ) ( <u>.pdf</u> ), Pages 3 ( <u>.xls</u> )
	Annual Report for 1999	( <u>.pdf</u> ), 4 ( <u>.tif</u> ) ( <u>.pdf</u> ), 30 ( <u>.pdf</u> ),
	•	31 ( <u>.pdf</u> ), 32 ( <u>.pdf</u> ), 33 ( <u>.pdf</u> ),
		34 ( <u>.pdf</u> ), 35 ( <u>.pdf</u> ), 36 ( <u>.pdf</u> ),
		37 ( <u>.pdf</u> ), 38 ( <u>.pdf</u> )

#### Websites

Website	Acronym	URL
Ship Observations Team	SOT	http://sot.jcommops.org

Voluntary Observing Ship Scheme VOS
Ship of Opportunity Programme SOOP
Automated Shipboard Aerological ASAP
Programme

http://www.bom.gov.au/jcomm/vos/
http://www.jcommops.org/soopip/
http://www.jcommops.org/sot/asap/

Joint WMO-IOC Technical JCOMM http://www.jcomm.info

Commission for Oceanography and

Marine Meteorology

JCOMM in situ Observations JCOMMOPS <a href="http://www.jcommops.org">http://www.jcommops.org</a>

Programme Support Centre

Global Ocean Observing System GOOS <a href="http://www.ioc-goos.org/">http://www.ioc-goos.org/</a>
Global Climate Observing System GCOS <a href="http://gcos.wmo.int/">http://gcos.wmo.int/</a>
WMO Integrated Global Observing WIGOS <a href="http://www.wmo.int/wigos">http://www.wmo.int/wigos</a>

System

Global Framework for Climate GFCS <a href="http://www.wmo.int/pages/gfcs/gfcs\_en.html">http://www.wmo.int/pages/gfcs/gfcs\_en.html</a>

Services

WMO Rolling Review of RRR <a href="http://www.wmo.int/egos">http://www.wmo.int/egos</a>

Requirements

#### References

1. Smith, N (ed), 2000. OceanObs 99 Conference Statement, 28 pp. WMO, Geneva.

2. The Second Report of the Adequacy of the Global Observing Systems for Climate in Support of the UNFCCC, 2003. GCOS-82, WMO/TD No 1143, WMO, Geneva-http://www.wmo.int/pages/prog/gcos/Publications/gcos-82 2AR.pdf

3. GCOS-92, October 2004, Implementation Plan for the Global Observing System for Climate in Support of the UNFCCC - <a href="http://www.wmo.int/pages/prog/gcos/Publications/gcos-92">http://www.wmo.int/pages/prog/gcos/Publications/gcos-92</a> GIP.pdf

4. JCOMM Observing System Implementation Goals for Building a Sustained Global Ocean Observing System in Support of the Global Earth Observation System of Systems (JCOMM-III, November 2009)

5. GCOS-138, August 2010, The 2010 Update of the Implementation Plan for the Global Observing System for Climate in Support of the UNFCCC - <a href="http://www.wmo.int/pages/prog/gcos/Publications/gcos-138.pdf">http://www.wmo.int/pages/prog/gcos/Publications/gcos-138.pdf</a>

6. OceanObs'09 Papers are available from http://www.oceanobs09.net/

#### LIST OF ACRONYMS

ACRE Atmospheric Circulation Reconstructions over the Earth

ADCP Acoustic Doppler Current Profilers
AIS Automatic Identification System
AMDAR Aircraft Meteorological Data Relay

AOML NOAA Atlantic Oceanographic and Meteorological Laboratory (USA)

AOPC Atmospheric Observation Panel for Climate

AP Air Pressure

Argo International profiling float programme (not an acronym)

asap As soon as possible

ASAP Automated Shipboard Aerological Programme
ASCII American Standard Code for Information Interchange

AST Argo Steering Team

ATLAS Autonomous Temperature Line Acquisition System

AWS Automatic Weather Station

BATHY FM 63–XI Ext. BATHY report of bathythermal observation

BOM Bureau of Meteorology (Australia)

BUFR FM 94 BUFR GTS format: Binary Universal Form for Representation of meteorological

data

BUOY FM 18 BUOY GTS format: Report of a buoy observation

CB Capacity-Building

CBS Commission for Basic Systems (WMO)
CCHDO CLIVAR and Carbon Hydrographic Data Office

CCI Commission for Climatology (CCI)
CDI SeaDataNET Common Data Index

CDMP Climate Database Modernization Programme (USA)

Cg Congress (WMO)

CIMO Commission on Instruments and Methods of Observation (WMO)

CLIVAR Climate Variability and Predictability (WCRP)

CM Contributing Member (of MCSS)

CMM Commission for Marine Meteorology (now replaced by JCOMM)

CO<sub>2</sub> Carbon dioxide

CPR Continuous Plankton Recorder

CSIRO Commonwealth Scientific and Industrial Research Organisation

CSV Comma Separated Values format

CTD Conductivity, Temperature, and Depth observing systems

DAC Data Assembly Centre
DAR Data Access and Retrieval

DB Data Buoy

DBCP Data Buoy Co-operation Panel (WMO-IOC)

DCP Data Collection Platform

DCPC Data Collection or Production Centre (of WIS infrastructure)

DCS Data Collection System

DMCG JCOMM Data Management Coordination Group DMPA JCOMM Data Management Programme Area

DOI Digital Object Identifier

E2E End-to-End Data Management E-ASAP EUMETNET ASAP Programme

EC Executive Council

ECMWF European Centre for Medium-Range Weather Forecasts

EEZ Exclusive Economic Zone

ENCODE (masking) Ship identification masking scheme whereby the actual call sign plus the date/time

groups are encoded (encrypted) within the VOS reports issued by the ships (date/time is included in the encrypted part to make that group vary from one report to the next); the date/time group is also being provided separately without encryption to permit use of the observations by users outside of the WMO community. Traditional open-source encryption methods use a public key for encoding and a private key for decoding. Private key is known by all WMO Members but is not made available outside of the

meteorological community.

EOV Essential Ocean Variable

ER Expected Result

ERDDAP NOAA's Environmental Research Division's Data Access Program

ESRL NOAA Earth System Research Laboratory (USA)

E-SURFMAR Surface Marine programme of the Network of European Meteorological Services,

**EUMETNET** 

ET-EGOS CBS Expert Team on the Evolution of the Global Observing System

ETMC Expert Team on Marine Climatology (JCOMM)

ETWS Expert Team on Wind Waves and Storm Surge (JCOMM)

EU European Union

EUCOS EUMETNET Composite Observing System
EUMETNET Network of European Meteorological Services

EUMETSAT European Organization for the Exploitation of Meteorological Satellites
EuroSITES European integrated network of open ocean multidisciplinary observatories

FAO Food and Agriculture Organization

FG First Guess Field

FRX Frequently Repeated XBT line
FSU Florida State University (USA)

FTP File Transfer Protocol
GAW Global Atmosphere Watch

GCC Global Collecting Centre (of MCSS)
GCOS Global Climate Observing System

GCOS-IP Implementation Plan for the Global Observing System for Climate in Support of the

United Nations Framework Convention on Climate Change

GCW Global Cryosphere Watch

GDAC Global Data Assembly / Acquisition Centre

GDP Global Drifter Programme
GEO Group on Earth Observations

GEOSS Global Earth Observation System of Systems
GFCS Global Framework for Climate Services

GHRSST Group for High Resolution SST

GISC Global Information System Centres (of WIS infrastructure)

GLOSS Global Sea-level Observing System (JCOMM)
GMDSS Global Maritime Distress and Safety System

GNWP Global NWP

GODAE Global Ocean Data Assimilation Experiment (GOOS)
GOOS Global Ocean Observing System (IOC, WMO, UNEP, ICSU)

GOS Global Observing System (WMO)

GO-SHIP

GOSUD Global Ocean Surface Underway Data Pilot Project

GPS Global Positioning System

GSM Global System for Mobile Communications

GTS Global Telecommunication System (of WWW of WMO)
GTSPP Global Temperature and Salinity Profile Programme

HDX High Density XBT line

HMEI Association of Hydro-Meteorological Equipment Industry

HRPT High Resolution Picture Transmissions

HRNWP High Resolution NWP

HRSST DBCP/GHRSST High Resolution SST Pilot Project

HTTP HyperText Transfer Protocol

IAPSO International Association for the Physical Sciences of the Oceans ICOADS International Comprehensive Ocean-Atmosphere Data Set (USA)

ICS International Chamber of Shipping ICSU International Council for Science

ICT-IOS Implementation / Coordination Team on the Integrated Observing System (CBS)

ID Identification Number

IGDDS Integrated Global Data Dissemination Service (satellite)

IHOInternational Hydrographic OrganizationIMEIInternational Mobile Equipment IdentityIMMTInternational Maritime Meteorological Tape

IMO International Maritime Organization

IMOP WMO Programme for Instruments and Methods of Observation

IMOS Australia's Integrated Marine Observing System INSPIRE Infrastructure for Spatial Information in Europe

IOC Intergovernmental Oceanographic Commission of UNESCO IOCCP International Ocean Carbon Coordination Project of IOC

IODE International Oceanographic Data and Information Exchange (IOC)

IOS Integrated Observing Systems

IP Implementation Plan

IPET-DRC CBS Inter Programme Expert Team on Data Representation and Codes

IPY International Polar Year (2007-2008)

ISO International Organization for Standardization

IT Information Technology

JCOMM Joint WMO-IOC Technical Commission for Oceanography and Marine Meteorology

JCOMM-III Third Session of JCOMM, Marrakech, Morocco, 4-12 November 2009

JCOMMOPS JCOMM in situ Observations Programme Support Centre

KML Keyhole Markup Language
LDCs Least Developed Countries
LDP ODP light Data Provider
LDX Low Density XBT line
LES Land Earth Station
M&G Manual and Guides

MAN JCOMM Management Committee

MASK (masking) Ship identification masking scheme whereby the ship's call sign is masked using a

unique identification number in place of the real ship's call sign in FM-13-XI Ext. SHIP reports that are distributed on the GTS. This unique identification number is allocated nationally or regionally. Allocation of unique numbers is coordinated regionally in case a group of countries from a region agrees to use the same scheme. The name of the NMHS recruiting country (i.e. not the country of the ship's registration) can be part of the masked call sign. To avoid confusion with ODAS and buoy numbers, the unique

Identification Numbers should start with an alphabetic letter.

MCP Marine Community Profile MCDS Marine Climate Data System

MCS Marine Core Services

MCS Marine Climatological Summary

MCSS Marine Climatological Summaries Scheme (WMO)

META-T Water Temperature instrument/platform Metadata Pilot Project (JCOMM)

MOFS
Mot-Ocean Forecasts and Services
MOU
Memorandum of Understanding
MQCS
Minimum Quality Control Standards
MSC
Meteorological Services of Canada
NAVOCEANO
NC
Naval Oceanographic Office (USA)
NC
National Centre (of WIS infrastructure)
NCDC
NOAA National Climatic Data Center (USA)

NCEP NOAA National Center for Environmental Prediction (USA)
NCOSM SOA National Centre of Ocean Standards and Metrology (China)

NDBC National Data Buoy Centre (of NOAA, USA)

NESDIS NOAA National Environmental Satellite Data and Information Service (USA)

NetCDF Network Common Data Form

NFP National Focal Point

NMC National Meteorological Centre

NMDIS SOA National Marine Data and Information Service (China)

NMHS National Meteorological and Hydrological Service
NOAA National Oceanic and Atmospheric Administration (USA)

NODC IODE National Oceanographic Data Centre
NVSRF Nowcasting and Very Short Range Forecasting

NWP Numerical Weather Prediction

NWS NOAA National Weather Service (USA)

OceanSITES OCEAN Sustained Interdisciplinary Timeseries Environment observation System

OCG Observations Coordination Group (JCOMM)
OCO NOAA Office of Climate Observation (USA)

ODP Ocean Data Portal (IODE)
ODS Ocean Data Standards process
OGC Open Geospatial Consortium

OOPC Ocean Observations Panel for Climate (GCOS-GOOS-WCRP)

OPA Observations Programme Area (JCOMM)

OPA-IG OPA Implementation Goals
OPAG Open Programme Area Group

OPAG-IOS CBS OPAG on the Integrated Global Observing System

OSE Observing System Experiment

OSMC NOAA Observing System Monitoring Center (USA)

OT OceanTeacher

OTN Ocean Tracking Network
PA Programme Area (of JCOMM)

PANGEA Partnerships for New GEOSS Applications (JCOMM)

pCO<sub>2</sub> Partial pressure of CO<sub>2</sub>
PMO Port Meteorological Officer
PMT Platform Messaging Transceivers

PO Project Office

POGO Partnership for Observation of the Global Oceans

QA Quality Assurance
QC Quality Control
QM Quality Management

QMF WMO Quality Management Framework

QMS Quality Management System RA WMO Regional Association

REAL (masking) Ship identification masking scheme whereby the actual (real) ship's call sign is used in

FM-13-XI Ext. SHIP reports that are distributed on the GTS.

RECLAIM RECovery of Logbooks And International Marine data

RM Responsible Member (of MCSS)

RMIC WMO-IOC Regional Marine Instrument Centre

RMS Root Mean Square

RRR Rolling Review of Requirements (WMO)
RSMC Regional Specialized Monitoring Centre
RTMC VOSClim Real-Time Monitoring Centre

RV Research Vessel

SAMOS Shipboard Automated Meteorological and Oceanographic System

SC Steering Committee

SCAR Scientific Committee on Antarctic Research
SCG Services Coordination Group (JCOMM)
SCOR Scientific Committee on Oceanic Research

SDN SeaDataNet

SeaDataNet Pan-European infrastructure for Ocean and Marine Data Management

SFSPA JCOMM Services and Forecasting Systems Programme Area

SHIP (masking) Ship identification masking scheme whereby a generic call sign using the four letters

"SHIP" is used in place of the ship's call sign in FM-13-XI Ext. SHIP reports that are

distributed on the GTS.

SHIP (report) FM-13 Ext. SHIP report of surface observation from a sea station

SIAF Seasonal to Inter-annual Forecast

SIO Scripps Institution of Oceanography (University of California, USA)

SLP Sea Level Pressure

SOA State Oceanic Administration (China)

SoG Statements of Guidance

SOOP Ship-Of-Opportunity Programme (JCOMM)
SOOPIP SOOP Implementation Panel (JCOMM)
SOOS Southern Ocean Observing System
SOT Ship Observations Team (JCOMM)

SSS Sea Surface Salinity
SST Sea-Surface Temperature

TAC Thematic Assemble Centre (TAC)

TAO Tropical Atmosphere Ocean network of tropical moorings

TC Technical Coordinator
TD Technical Document
TDCF Table Driven Code Form

TEMP SHIP FM 36-XI Ext. TEMP SHIP report of upper-level pressure, temperature, humidity and

wind report from a sea station

TOGA Tropical Atmosphere and Global Ocean programme

ToR Terms of Reference TR Technical Report TSG Thermosalinograph

TT Task Team

TT-TDC Task Team on Table Driven Codes (JCOMM/DMPA)

UN United Nations

UNEP United Nations Environment Programme

UNESCO United National Educational, Scientific and Cultural Organization UNFCCC United Nations Framework Convention on Climate Change

UOT Upper Ocean Thermal review
URL Uniform Resource Locator
USA United States of America
USD United States Dollar

VCP Voluntary Cooperation Programme VOS Voluntary Observing Ship (WMO)

VOSClim VOS Climate Project VOS-DP VOS Donation Programme

VOSP VOS Panel

VOS-TAG E-SURFMAR VOS Technical Advisory Group

W3C World Wide Web Consortium WCC-3 World Climate Conference 3

WCRP World Climate Research Programme

WDC ICSU World Data Centre (ICSU system of WDCs is now replaced by the ICSU World

Data System)

WIGOS WMO Integrated Global Observing System

WIP WIGOS Implementation Plan WIS WMO Information System

WMO World Meteorological Organization (UN)

WOA World Ocean Atlas

WOCE World Ocean Circulation Experiment
WOD World Ocean Database (USA)
WWW World Weather Watch (WMO)
XBT Expendable BathyThermograph

XCTD Expendable Conductivity/Temperature/Depth

XML Extensible Markup Language